

APPENDIX A

Title: SURFACE WATER STRATEGY

Project: Alington Estate, Little Barford, Bedfordshire Client: The Executors of the Late Nigel Alington

Project no: 60830



Flood map for planning

Your reference Location (easting/northing) Created

60830 518022/256851 2 Aug 2021 15:38

Your selected location is in flood zone 1, an area with a low probability of flooding.

This means:

- you don't need to do a flood risk assessment if your development is smaller than 1
 hectare and not affected by other sources of flooding
- you may need to do a flood risk assessment if your development is larger than 1
 hectare or affected by other sources of flooding or in an area with critical drainage
 problems

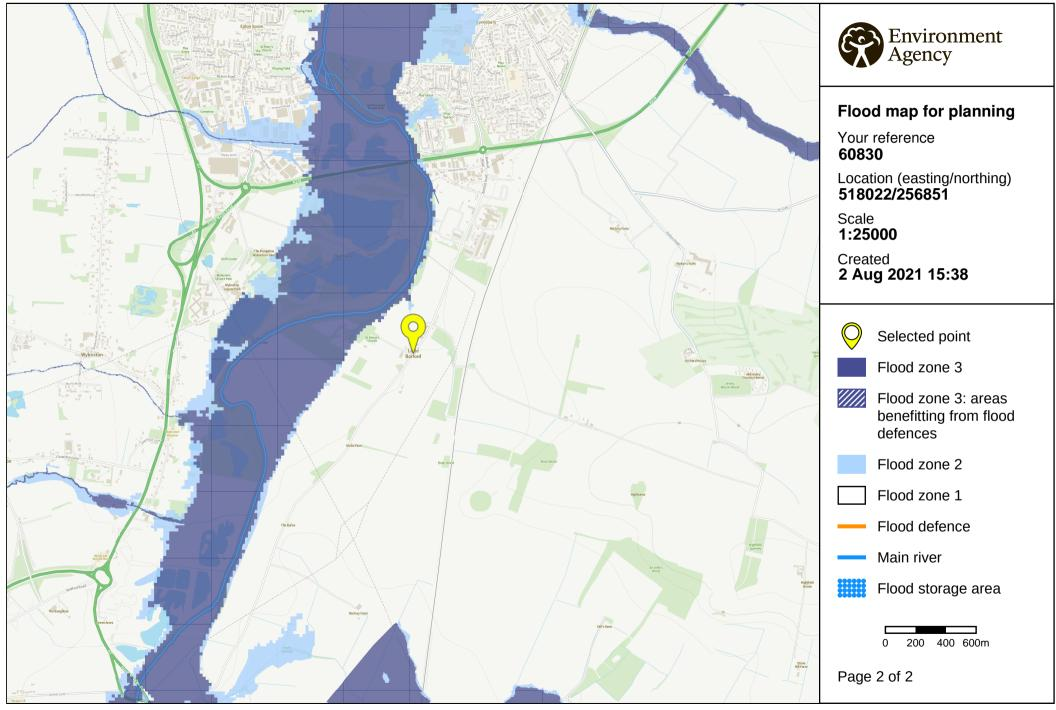
Notes

The flood map for planning shows river and sea flooding data only. It doesn't include other sources of flooding. It is for use in development planning and flood risk assessments.

This information relates to the selected location and is not specific to any property within it. The map is updated regularly and is correct at the time of printing.

Flood risk data is covered by the Open Government Licence which sets out the terms and conditions for using government data. https://www.nationalarchives.gov.uk/doc/open-government-licence/version/3/

Use of the address and mapping data is subject to Ordnance Survey public viewing terms under Crown copyright and database rights 2021 OS 100024198. https://flood-map-for-planning.service.gov.uk/os-terms



© Environment Agency copyright and / or database rights 2021. All rights reserved. © Crown Copyright and database right 2021. Ordnance Survey licence number 100024198.



APPENDIX B

Title: SURFACE WATER STRATEGY

Project: Alington Estate, Little Barford, Bedfordshire Client: The Executors of the Late Nigel Alington

Project no: 60830

Flood risk assessments: Climate change allowances

Application of the allowances and local considerations

East Anglia; Essex, Norfolk, Suffolk, Cambridgeshire and Bedfordshire

1) The climate change allowances

The National Planning Practice Guidance refers planners, developers and advisors to the Environment Agency guidance on considering climate change in Flood Risk Assessments (FRAs). This guidance was updated in February 2016 and is available on Gov.uk. The guidance can be used for planning applications, local plans, neighbourhood plans and other projects. It provides climate change allowances for peak river flow, peak rainfall, sea level rise, wind speed and wave height. The guidance provides a range of allowances to assess fluvial flooding, rather than a single national allowance. It advises on what allowances to use for assessment based on vulnerability classification, flood zone and development lifetime.

2) Assessment of climate change impacts on fluvial flooding

Table A below <u>indicates</u> the level of technical assessment of climate change impacts on fluvial flooding appropriate for new developments depending on their scale and location. This should be used as **a guide only**. Ultimately, the agreed approach should be based on expert local knowledge of flood risk conditions, local sensitivities and other influences. For these reasons we recommend that applicants and / or their consultants should contact the Environment Agency at the preplanning application stage to confirm the assessment approach, on a case by case basis. Table A defines three possible approaches to account for flood risk impacts due to climate change, in new development proposals:

- Basic: Developer can add an allowance to the 'design flood' (i.e. 1% annual probability) peak levels to account for potential climate change impacts. The allowance should be derived and agreed locally by Environment Agency teams.
- Intermediate: Developer can use existing modelled flood and flow data to construct a stage-discharge rating curve, which can be used to interpolate a flood level based on the required peak flow allowance to apply to the 'design flood' flow.
- **Detailed:** Perform detailed hydraulic modelling, through either re-running Environment Agency hydraulic models (if available) or construction of a new model by the developer.

Table A – Indicative guide to assessment approach

VULNERABILITY	FLOOD	DEVELOPMENT TYPE						
CLASSIFICATION	ZONE	MINOR	SMALL-MAJOR	LARGE-MAJOR				
FOOFNITIAL	Zone 2	Detailed						
ESSENTIAL INFRASTRUCTURE	Zone 3a	Detailed						
INTRASTRUCTURE	Zone 3b	Detailed						
	Zone 2	Intermediate/ Basic	Intermediate/ Basic	Detailed				
HIGHLY VULNERABLE	Zone 3a	Not appropriate development						
VULNERABLE	Zone 3b	Not appropriate development						
MODE	Zone 2	Basic	Basic	Intermediate/ Basic				
MORE	Zone 3a	Intermediate/ Basic	Detailed					
VULNERABLE	Zone 3b	Not appropriate developn	nent					
LESS	Zone 2	Basic	Basic	Intermediate/ Basic				
VULNERABLE	Zone 3a	Basic	Basic	Detailed				
VULNERABLE	Zone 3b	Not appropriate development						
WATER	Zone 2	None						
WATER	Zone 3a	Intermediate/ Basic						
COMPATIBLE	Zone 3b	Detailed						

Note: Where the table states 'not appropriate development', this is in line with national planning policy. If in exceptional circumstances such development types are proposed in these locations, we would expect a detailed modelling approach to be used.

NOTES:

- Minor: 1-9 dwellings/ less than 0.5 ha | Office / light industrial under 1 ha | General industrial under 1 ha | Retail under 1 ha | Gypsy/traveller site between 0 and 9 pitches
- Small-Major: 10 to 30 dwellings | Office / light industrial 1ha to 5ha | General industrial 1ha to 5ha | Retail over 1ha to 5ha | Gypsy/traveller site over 10 to 30 pitches
- Large-Major: 30+ dwellings | Office / light industrial 5ha+ | General industrial 5ha+ | Retail 5ha+ | Gypsy/traveller site over 30+ pitches | any other development that creates a non residential building or development over 1000 sq m.

The assessment approach should be agreed with the Environment Agency as part of preplanning application discussions to avoid abortive work.

3) Specific local considerations

Where the Environment Agency and the applicant and / or their consultant has agreed that a 'basic' level of assessment is appropriate the figures in Table B below can be used as a precautionary allowance for potential climate change impacts on peak 'design' (i.e. 1% annual probability) fluvial flood level rather than undertaking detailed modelling.

Table B – Local precautionary allowances for potential climate change impacts

Essex, Norfolk and Suffolk

Hydraulic Model (Watercourse)	Central	Higher Central	Upper		
Blackwater & Brain -	500mm	600mm	900mm		
Blackwater between TL7520925623 and					
TL7820324314					
Brain between TL7373323312 and TL7683821321					
Chelmer - between TL6872107082 and	350mm	450mm	750mm		
TL7161609422 and TL7436306592					
Colne (Model Extent)	450mm	600mm	950mm		
Gipping – Downstream of Needham Market	400mm	500mm	850mm		
Gipping – Needham Market and upstream including Somersham W/C	200mm	250mm	400mm		
Norwich Downstream of TG2332009072	450mm	600mm	950mm		
Norwich Upstream of TG2332009072	600mm	800mm	1200mm		
Wensum (Model Extent)	400mm	500mm	800mm		
Yare (Model Extent)	200mm	250mm	450mm		
Broads (2008 Model Extent)	Please use the current 1 in 1000 (0.1%) annual				
Bure and Ant (2012 Model Extent)	2012 Model Extent) probability inc				
Other main rivers, tributaries and ordinary watercourses	probability including climate change allowance For other main rivers, tributaries and ordinary watercourses that are not stated above, basic allowances have not been calculated. In this instance you can either: • If flow data is available you can reques data from us and can conduct an intermediate assessment yourself • Or alternatively, you can choose to undertake a Detailed Assessment and "perform detailed hydraulic modelling, through either re-running our hydraulic models (if available) or constructing a r				

Cambridgeshire and Bedfordshire

Watercourse / Model	Central	Higher Central	Upper End
Alconbury Brook	600mm	700mm	900mm
River Kym			
Lower Ouse (Model	700mm	800mm	1100mm
Extent)			
Mid Ouse (Cold	700mm	800mm	1100mm
Brayfield to Bromham –			
between			
SP9156852223 and			
TL0132950919)			
Mid Ouse (East of	700mm	850mm	1200mm
Bedford to Roxton –			
between			
TL0791848903 and			
TL1618854543)			
River Hiz and River	400mm	450mm	550mm
Purwell			
River Ivel	500mm	600mm	750mm
Pix Brook	450mm	500mm	600mm
Potton Brook	500mm	600mm	700mm
River Cam and	600mm	700mm	950mm
tributaries (excluding			
the Cam Lodes and the			
Slade System)			
Great Barford (ordinary	500mm	550mm	650mm
watercourses)			
Bromham (ordinary	550mm	650mm	850mm
watercourse)			

NOTES:

Urban areas excluded from the 'basic' approach: St Ives, Holywell, Godmanchester, Swavesey, Over, Bedford, Newport Pagnell, Buckingham and Leighton Buzzard. More detailed assessment of climate change allowances will need to be undertaken in these locations.

Use of these allowances will only be accepted after discussion with the Environment Agency.

4) Fluvial food risk mitigation

For planning consultations where we are a statutory consultee and our <u>Flood risk standing</u> advice **does not** apply we use the following benchmarks to inform flood risk mitigation for different vulnerability classifications. <u>These are a guide only</u>. We strongly recommend you contact us at the pre-planning application stage to confirm this on a case by case basis. For planning consultations where we are not a statutory consultee or our <u>Flood risk Standing advice</u> applies we recommend local planning authorities and developers use these benchmarks but we do not expect to be consulted.

- For development classed as 'Essential Infrastructure' our benchmark for flood risk mitigation is
 for it to be designed to the 'upper end' climate change allowance for the epoch that most closely
 represents the lifetime of the development, including decommissioning.
- For highly vulnerable or more vulnerable developments in flood zone 2, the 'central' climate change allowance is our minimum benchmark for flood risk mitigation, and in flood zone 3 the 'higher central' climate change allowance is our minimum benchmark for flood risk mitigation. In sensitive locations it may be necessary to use the higher central (in flood zone 2) and the upper end allowance (in flood zone 3).
- For water compatible or less vulnerable development (e.g. commercial), the 'central' climate change allowance for the epoch that most closely represents the lifetime of the development is our minimum benchmark for flood risk mitigation. In sensitive locations it may be necessary to use the higher central (particularly in flood zone 3) to inform built in resilience.

For a visual representation of the above, please see Tables 1 and 2 overleaf.

5) Development in Tidal Areas

There is no change to the way we respond to sites affected solely by tidal flood risk as the sea level allowances are unchanged.

6) Our Service

Non-chargeable service

We will give a free opinion on:

- What climate change allowance to apply to a particular development type
- Which technical approach is suitable in the FRA

Chargeable service:

- Review of climate change impacts using intermediate and detailed technical approaches (i.e. modelling review)
- Assessment and review of proposals for managed adaptation.

Table 1 p					
River basin district	Allowance category	Total potential change anticipated for '2020s' (2015 to 39)	Total potential change anticipated for '2050s' (2040 to 2069)	Total potential change anticipated for '2080s' (2070 to 2115)	
Anglian	Upper end	25%	35%	65%	
	Higher central	15%	20%	35%	
	Central	10%	15%	25%	
Thames	Upper end	25%	35%	70%	
	Higher central	15%	25%	35%	
	Central	10%	15%	25%	

Table 2: Using peak river flow allowances for flood risk assessments

Flood Zone	Essential Infrastructure	Highly Vulnerable	More Vulnerable	Less Vulnerable	Water Compatible
2	higher central and upper end allowances	higher central and upper end allowances	central and higher central allowances	central allowance	none of the allowances
3a	upper end allowance	Х	higher central and upper end	central and higher central	central allowance
3b	upper end allowance	Х	X	X	central allowance

X – Development should not be permitted

There may be circumstances where local evidence supports the use of other data or allowances. Where you think this is the case we may want to check this data and how you propose to use it.

If (exceptionally) development is considered appropriate when not in accordance with flood zone vulnerability categories, then it would be appropriate to use the upper end allowance.

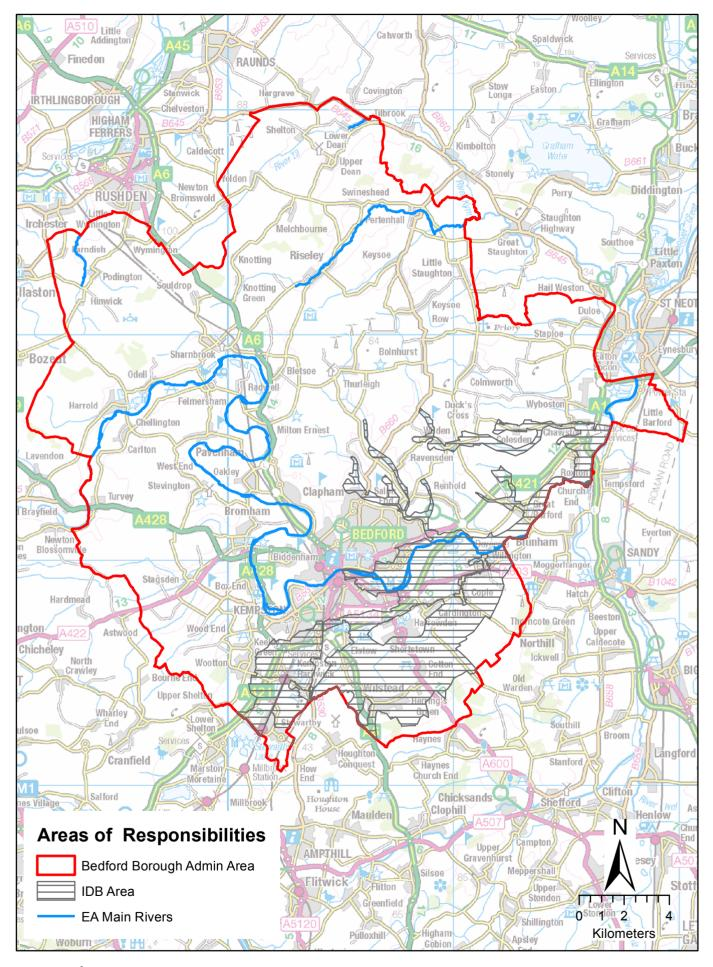


APPENDIX C

Title: SURFACE WATER STRATEGY

Project: Alington Estate, Little Barford, Bedfordshire Client: The Executors of the Late Nigel Alington

Project no: 60830

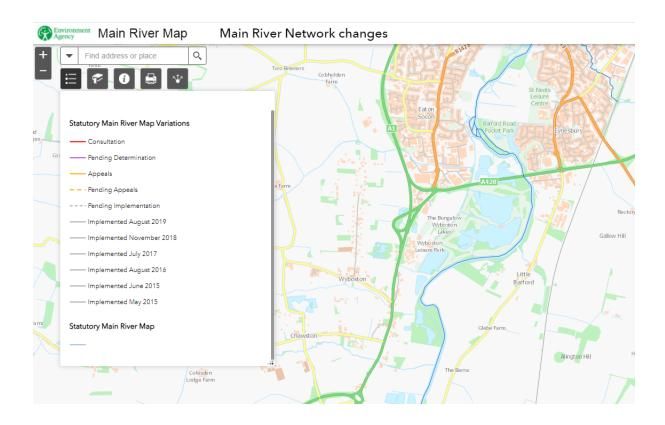




Bedford Borough Council Areas of Responsibilities

1:168,115

Environment Agency – Main River Mapping Dated 27.5.21





APPENDIX D

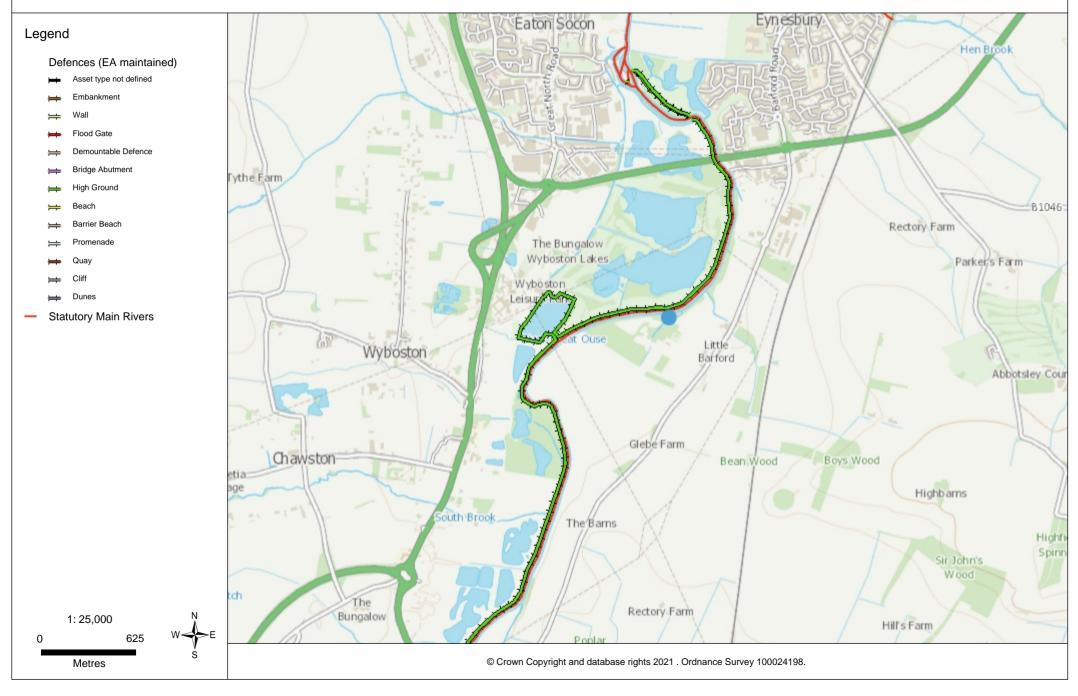
Title: SURFACE WATER STRATEGY

Project: Alington Estate, Little Barford, Bedfordshire Client: The Executors of the Late Nigel Alington

Project no: 60830

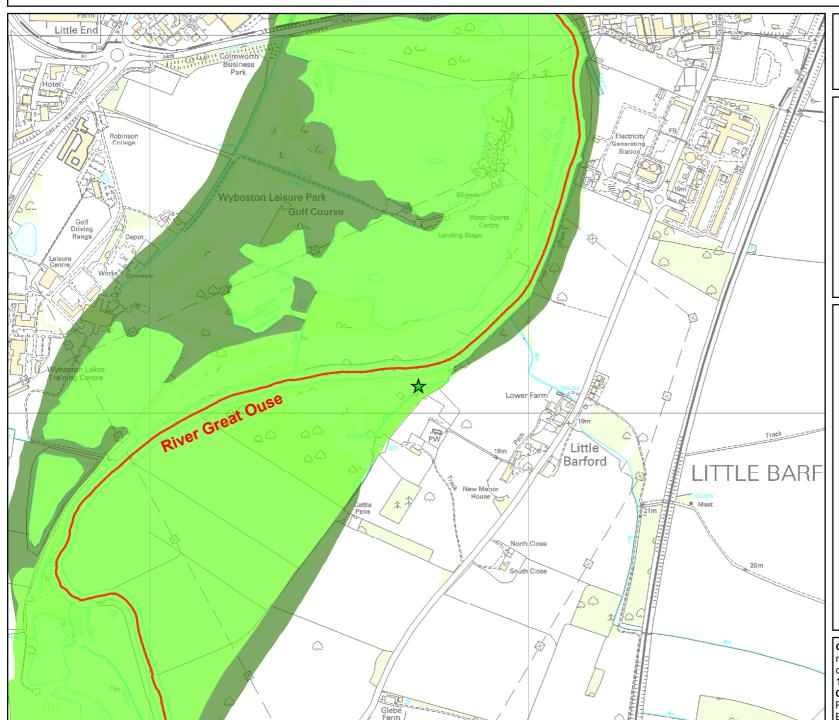
Title





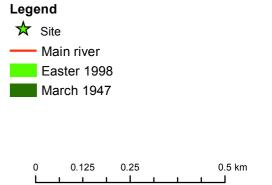
Recorded Flood Event Outlines centred on land at Little Barford

NGR TL1771057072 Ref 206031 Created 03/03/2021



Environment Agency Bromholme Lane, Brampton, Cambridgeshire PE28 4NE





Information

Recorded Outlines - The recorded flood outlines provided are only indicative and may not accurately represent the area that flooded in the named events. Our historic flood event outlines do not provide a definitive record of flooding. It is possible that there will be an absence of datail in places where we have not been able to record the extent of flooding. It is also possible for errors occur in the digitisation of historic records of flooding.

Recorded Outlines - There may be other flood events that have occurred that we have not been able to produce an outline for.

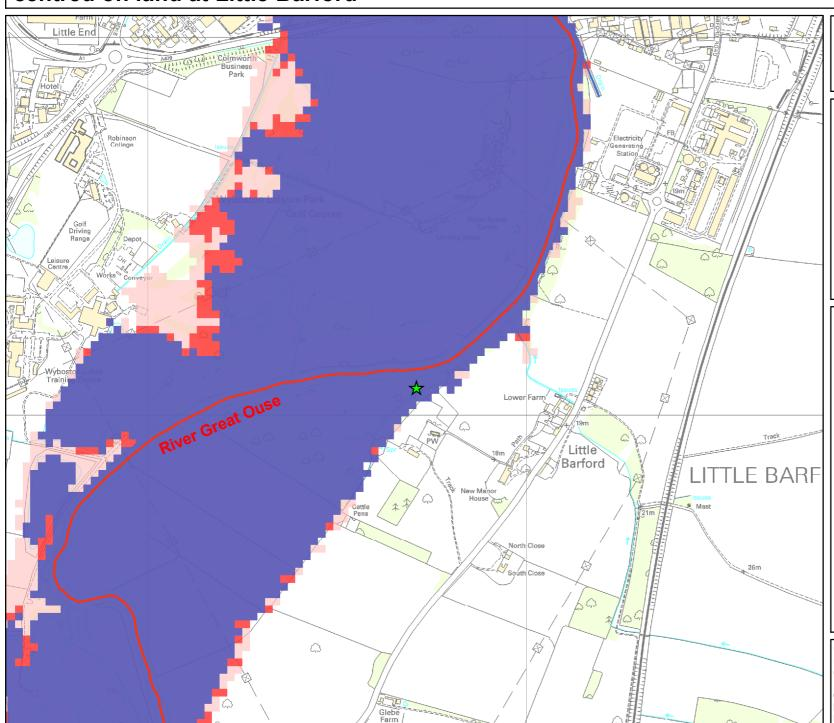
Recorded Outlines - The historic flood event outlines are based on a combination of anecdotal evidence, Environment Agency staff observations and survey.

Copyright © Environment Agency copyright and / or database rights 2021. All rights reserved. © Crown Copyright and database right. All rights reserved. Environment Agency, 100026380, 2021.

Contact Us: National Customer Contact Centre, PO Box 544, Rotherham, S60 1BY Tel: 03708 506 506 (Mon-Fri 8-6). Email: enquiries@environment-agency.gov.uk

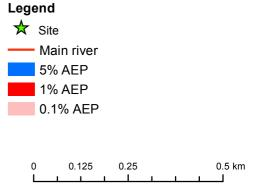
Defended Model Flood Outlines centred on land at Little Barford

NGR TL1771057072 Ref 206031 Created 03/03/2021



Environment Agency Bromholme Lane, Brampton, Cambridgeshire PE28 4NE





Information

Model Tolerance - Any data included in this product is subject to a standard modelling tollerance of +/- 150mm. The fluvial models used to produce these results are intended for strategic scale use only.

Flood Risk Assessments - The Environment Agency recommends any Flood Risk Assessment should only consider these results in the context of a site specific assessment.

AEP - Annual Exceedance Probability - The probability of a given event occurring in any one year. Please note this is not a return period.

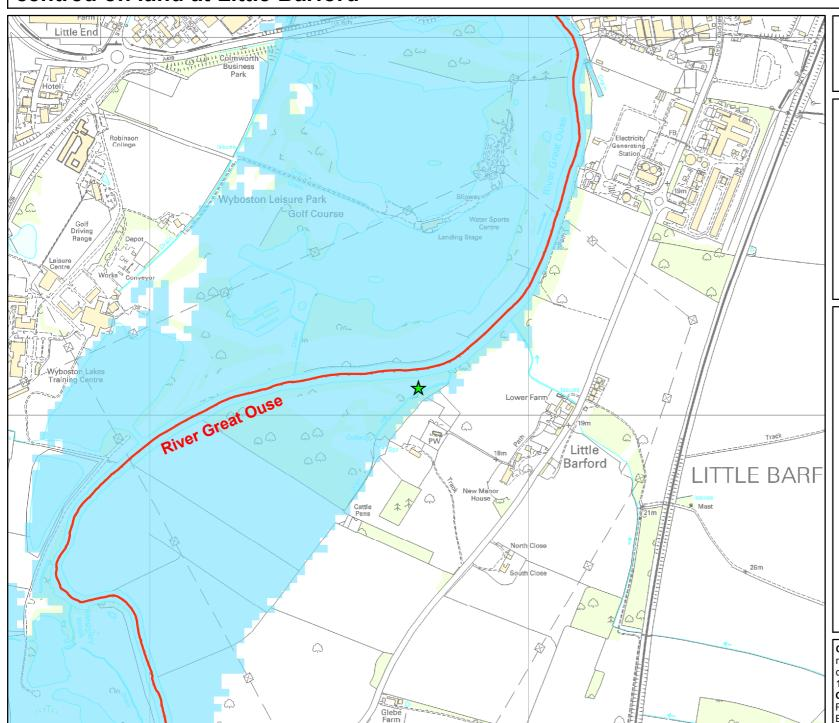
Strategic Scale Model - This model has been designed for catchment wide flood risk mapping. It should be noted that it was not created to produce flood levels for specific development sites within the catchment. Modelled outlines take into account catchment wide defences if present.

Copyright © Environment Agency copyright and / or database rights 2021. All rights reserved. © Crown Copyright and database right. All rights reserved. Environment Agency, 100026380, 2021.

Contact Us: National Customer Contact Centre, PO Box 544, Rotherham, S60 1BY Tel: 03708 506 506 (Mon-Fri 8-6). Email: enquiries@environment-agency.gov.uk

Defended Climate Change Model Flood Outlines centred on land at Little Barford


NGR TL1771057072 Ref 206031 Created 03/03/2021



Environment Agency Bromholme Lane, Brampton, Cambridgeshire PE28 4NE

Legend





Information

Model Tolerance - Any data included in this product is subject to a standard modelling tollerance of +/- 150mm. The fluvial models used to produce these results are intended for strategic scale use only.

Flood Risk Assessments - The Environment Agency recommends any Flood Risk Assessment should only consider these results in the context of a site specific assessment.

AEP - Annual Exceedance Probability - The probability of a given event occurring in any one year. Please note this is not a return period.

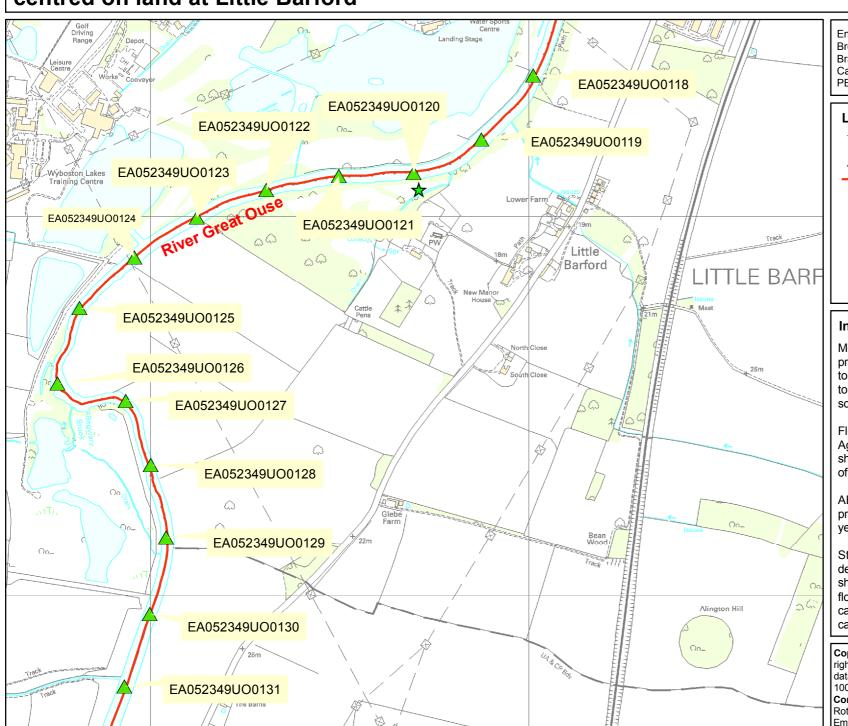
Strategic Scale Model - This model has been designed for catchment wide flood risk mapping. It should be noted that it was not created to produce flood levels for specific development sites within the catchment. Modelled outlines take into account catchment wide defences if present.

Copyright © Environment Agency copyright and / or database rights 2021. All rights reserved. © Crown Copyright and database right. All rights reserved. Environment Agency, 100026380, 2021.

Contact Us: National Customer Contact Centre, PO Box 544, Rotherham, S60 1BY Tel: 03708 506 506 (Mon-Fri 8-6). Email: enquiries@environment-agency.gov.uk

Modelled Node Point Locations centred on land at Little Barford

NGR TL1771057072 Ref 206031 Created 03/03/2021



Environment Agency Bromholme Lane. Brampton, Cambridgeshire PE28 4NE





Modelled Node Point

Main river

0.125 0.25

Information

Model Tolerance - Any data included in this product is subject to a standard modelling tollerance of +/- 150mm. The fluvial models used to produce these results are intended for strategic scale use only.

Flood Risk Assessments - The Environment Agency recommends any Flood Risk Assessment should only consider these results in the context of a site specific assessment.

AEP - Annual Exceedance Probability - The probability of a given event occurring in any one year. Please note this is not a return period.

Strategic Scale Model - This model has been designed for catchment wide flood risk mapping. It should be noted that it was not created to produce flood levels for specific development sites within the catchment. Modelled outlines take into account catchment wide defences if present.

Copyright © Environment Agency copyright and / or database rights 2021. All rights reserved. © Crown Copyright and database right. All rights reserved. Environment Agency, 100026380, 2021.

Contact Us: National Customer Contact Centre, PO Box 544, Rotherham, S60 1BY Tel: 03708 506 506 (Mon-Fri 8-6). Email: enquiries@environment-agency.gov.uk





Reference	206031
Number	

Site	Little Barford PE19 6YD

Customer	

NGR TL1771057072

Datasheet - Product 4

03 March 2021 NGR

This datasheet provides supporting information for your Product 4. It will be clearly indicated if we are unable to provide information to fulfil any part of your request.

Model Summary

Model Name	Model Code		
Lower Ouse	EA052349		

Important Information

The following information should considered when using the material provided to fulfil this request.

Information	
Limited Modelled Extents Provided	We have only provided a limited number of modelled flood extents for clarity. If you require further extents we will be happy to provide them.
Climate Change Allowances	The 1%+CC AEP flood level in the tables will be based on the 1% annual probability flood event including an additional 20% increase in peak flows to account for climate change impacts. Guidance on climate change allowances for the purpose of flood risk assessments is available on our website at https://www.gov.uk/guidance/flood-risk-assessments-climate-change-allowances. You may need to undertake further assessment / modelling of future flood risk using different climate change allowances to ensure your assessment of future flood risk is based on the best available evidence.

Modelled Water Levels and Flows

The following tables provide modelled in channel water level and flow values. Values are provided for Annual Exceedence Probability (AEP) events, which is the probability of a given event occurring in any one year. This is not a return period.

The fluvial models used to produce these results are intended for strategic scale use only.

If the tables show a value of -9999, this indicates that we have no level or flow data for that particular AEP or node point.

Level Data

Level values are measured in metres above Ordnance Datum (m aOD).

All level data included are subject to standard modelling tolerance of +/-150 millimetres.

Present Day Levels

Node	Model	Easting	Northing	20%	10%	5%	4%	2%	1.33%	1%	0.5%	0.1%
EA052349UO0118	EA052349	518012	257373	15.87	15.96	-9999	16.08	16.17	16.23	16.27	16.37	16.73
EA052349UO0119	EA052349	517875	257204	15.88	15.97	-9999	16.1	16.19	16.24	16.28	16.38	16.74
EA052349UO0120	EA052349	517696	257116	15.89	15.98	-9999	16.11	16.2	16.26	16.29	16.39	16.75
EA052349UO0121	EA052349	517498	257108	15.92	16.02	-9999	16.15	16.25	16.31	16.34	16.44	16.79
EA052349UO0122	EA052349	517307	257070	15.97	16.07	-9999	16.21	16.3	16.36	16.39	16.49	16.83
EA052349UO0123	EA052349	517123	256998	16.01	16.12	-9999	16.26	16.37	16.43	16.46	16.57	16.91
EA052349UO0124	EA052349	516958	256893	16.04	16.15	-9999	16.3	16.4	16.46	16.5	16.6	16.94
EA052349UO0125	EA052349	516813	256758	16.07	16.18	-9999	16.33	16.44	16.5	16.53	16.64	16.97
EA052349UO0126	EA052349	516755	256558	16.18	16.27	16.36	16.4	16.49	16.55	16.58	16.68	17
EA052349UO0127	EA052349	516935	256513	16.25	16.35	16.44	16.46	16.54	16.59	16.62	16.71	17.01
EA052349UO0128	EA052349	517001	256343	16.34	16.44	16.52	16.55	16.62	16.67	16.7	16.78	17.06
EA052349UO0129	EA052349	517042	256152	16.38	16.49	16.58	16.6	16.69	16.74	16.77	16.86	17.16
EA052349UO0130	EA052349	516999	255949	16.44	16.55	16.64	16.67	16.77	16.82	16.85	16.96	17.27
EA052349UO0131	EA052349	516932	255758	16.47	16.59	16.69	16.73	16.82	16.88	16.91	17.01	17.32

Climate Change Level

Node	Model	Easting	Northing	1%+20%cc	1%+25%cc	1%+35%cc	1%+65%cc	0.5%+20%cc	0.1%+20%cc
EA052349UO0118	EA052349	518012	257373	16.42	-9999	-9999	-9999	-9999	-9999
EA052349U00119	EA052349	517875	257204	16.43	-9999	-9999	-9999	-9999	-9999
EA052349UO0120	EA052349	517696	257116	16.44	-9999	-9999	-9999	-9999	-9999
EA052349U00121	EA052349	517498	257108	16.49	-9999	-9999	-9999	-9999	-9999
EA052349UO0122	EA052349	517307	257070	16.54	-9999	-9999	-9999	-9999	-9999
EA052349UO0123	EA052349	517123	256998	16.61	-9999	-9999	-9999	-9999	-9999
EA052349UO0124	EA052349	516958	256893	16.65	-9999	-9999	-9999	-9999	-9999
EA052349U00125	EA052349	516813	256758	16.68	-9999	-9999	-9999	-9999	-9999
EA052349UO0126	EA052349	516755	256558	16.72	-9999	-9999	-9999	-9999	-9999
EA052349UO0127	EA052349	516935	256513	16.75	-9999	-9999	-9999	-9999	-9999
EA052349UO0128	EA052349	517001	256343	16.81	-9999	-9999	-9999	-9999	-9999
EA052349U00129	EA052349	517042	256152	16.9	-9999	-9999	-9999	-9999	-9999
EA052349UO0130	EA052349	516999	255949	17	-9999	-9999	-9999	-9999	-9999
EA052349U00131	EA052349	516932	255758	17.06	-9999	-9999	-9999	-9999	-9999

Flow Data

Flow values are measured in cubic metres per second (cumecs - m3/s).

Present Day Flows

Node	Model	Easting	Northing	20%	10%	5%	4%	2%	1.33%	1%	0.5%	0.1%
EA052349UO0118	EA052349	518012	257373	84.56	91	-9999	100.5	107.5	111.1	113.7	118.9	131.9
EA052349UO0119	EA052349	517875	257204	94.3	103.9	-9999	117.4	127.1	132.3	135.6	142.8	157.1
EA052349UO0120	EA052349	517696	257116	105.5	116.8	-9999	130.2	139.8	144.8	148.0	154.6	168.0
EA052349UO0121	EA052349	517498	257108	103.7	114.6	-9999	126.9	135.5	140.1	142.9	149.6	163.4
EA052349UO0122	EA052349	517307	257070	96.41	105.7	-9999	117.1	125.7	130.7	134.0	141.9	161.6
EA052349UO0123	EA052349	517123	256998	92.63	98.26	-9999	104.7	109.1	111.8	113.3	117.8	125.9
EA052349UO0124	EA052349	516958	256893	95.99	101.0	-9999	104.7	106.6	109.0	110.2	114.0	125.6
EA052349UO0125	EA052349	516813	256758	110.3	114.7	-9999	116.1	117.6	118.3	119.3	120.8	125.5
EA052349UO0126	EA052349	516755	256558	112.1	122.0	127.0	127.3	128.6	129.3	129.9	132.6	148.1
EA052349UO0127	EA052349	516935	256513	104.2	113.4	120.4	122.3	129.2	133.7	136.3	143.6	167.8
EA052349UO0128	EA052349	517001	256343	104.2	113.4	123.3	127.0	139.8	147.0	152.0	166.3	200.3
EA052349UO0129	EA052349	517042	256152	106.0	118.5	131.1	135.0	146.3	151.9	156.3	168.4	199.8
EA052349UO0130	EA052349	516999	255949	106.0	118.6	130.6	134.1	143.5	147.9	151.2	159.9	189.3
EA052349U00131	EA052349	516932	255758	104.8	113	121.3	124.2	133.7	139.4	143.4	154.5	190.4

Climate Change Flows

Node	Model	Easting	Northing	1%+20%cc	1%+25%сс	1%+35%сс	1%+65%cc	0.5%+20%cc	0.1%+20%cc
EA052349UO011 8	EA052349	518012	257373	121.6	-9999	-9999	-9999	-9999	-9999
EA052349UO011 9	EA052349	517875	257204	146.3	-9999	-9999	-9999	-9999	-9999
EA052349UO012 0	EA052349	517696	257116	157.9	-9999	-9999	-9999	-9999	-9999
EA052349UO012 1	EA052349	517498	257108	153.3	-9999	-9999	-9999	-9999	-9999
EA052349UO012 2	EA052349	517307	257070	146.5	-9999	-9999	-9999	-9999	-9999
EA052349UO012 3	EA052349	517123	256998	120.0	-9999	-9999	-9999	-9999	-9999
EA052349UO012 4	EA052349	516958	256893	116.6	-9999	-9999	-9999	-9999	-9999
EA052349UO012 5	EA052349	516813	256758	121.0	-9999	-9999	-9999	-9999	-9999
EA052349UO012 6	EA052349	516755	256558	134.8	-9999	-9999	-9999	-9999	-9999
EA052349UO012 7	EA052349	516935	256513	147.6	-9999	-9999	-9999	-9999	-9999
EA052349UO012 8	EA052349	517001	256343	172.4	-9999	-9999	-9999	-9999	-9999
EA052349UO012 9	EA052349	517042	256152	173.2	-9999	-9999	-9999	-9999	-9999
EA052349UO013 0	EA052349	516999	255949	163.6	-9999	-9999	-9999	-9999	-9999
EA052349UO013	EA052349	516932	255758	159.2	-9999	-9999	-9999	-9999	-9999

Recorded Flood Events

Where included, the Recorded Flood Event Outlines map provides an indication of areas which have flooded. Not all properties shown to be within the outline will have flooded.

Flood Event	Start	End	Source	Cause
Easter 1998	08/04/1998	15/04/1998	Main River	Channel Capacity Exceeded (no raised defences)
March 1947	13/03/1947	17/03/1947	Main River	Channel Capacity Exceeded (no raised defences)

General Information

Flood Map for Planning (Rivers and Sea

The Flood Map for Planning (Rivers and Sea) indicates the area at risk of flooding for a flood event with a 0.5% chance of occurring in any year for flooding from the sea, or a 1% chance of occurring in any year for fluvial (river) flooding (Flood Zone 3).

It also shows the extent of the Extreme Flood Outlines (Flood Zone 2) which represents the extent of a flood event with a 0.1% chance of occurring in any year, or the highest recorded historic extent if greater. The Flood Zones refer to the land at risk of flooding and do not refer to individual properties.

The Flood Map for Planning (Rivers and Sea) can be viewed and downloaded as a PDF file on GOV.UK by following this link: https://flood-map-for-planning.service.gov.uk or downloaded in GIS format under an open data licence from the following address: https://data.gov.uk/publisher/environment-agency

The Flood Map is updated on a quarterly basis to account for any amendments required.

Surface Water, Ordinary Watercourses and Groundwater Flooding

Lead Local Flood Authorities (LLFA) are responsible for managing local flood risk from ordinary watercourses, surface water flooding and groundwater flooding. You should check with the LLFA as they may have more up to date information regarding this type of flooding.

The Risk of Flooding from Surface Water Flood Map can be viewed and downloaded as a PDF file on GOV.UK by following this link: https://flood-warning-information.service.gov.uk/long-term-flood-risk

Information on how to reduce the impact of flooding from groundwater can be found online by the following link: https://www.gov.uk/government/publications/flooding-from-groundwater

Flooding from Reservoirs

The Risk of Flooding from Reservoirs Flood Map can be viewed and downloaded as a PDF file on GOV.UK by following this link: https://flood-warning-information.service.gov.uk/long-term-flood-risk

Sewer Flooding

Your local water company may have information on sewage flooding in your area of interest.

Areas Benefitting from Defence

Areas Benefitting from Defences show the area benefiting from defences from a 1 in 100 (1% AEP) year fluvial event or a 1 in 200 (0.5% AEP) tidal/coastal event.

The associated dataset can be downloaded in GIS from the following link: https://data.gov.uk/dataset/flood-map-for-planning-rivers-and-sea-areas-benefiting-from-defences



APPENDIX E

Title: SURFACE WATER STRATEGY

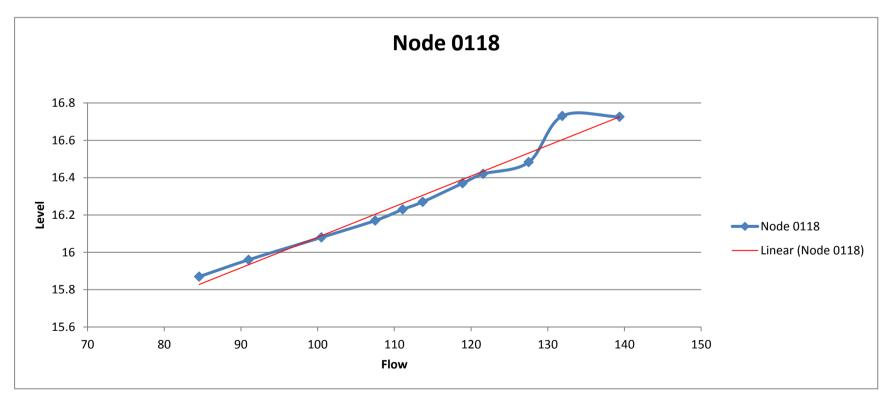
Project: Alington Estate, Little Barford, Bedfordshire Client: The Executors of the Late Nigel Alington

Project no: 60830



River Great Ouse - Little Barford

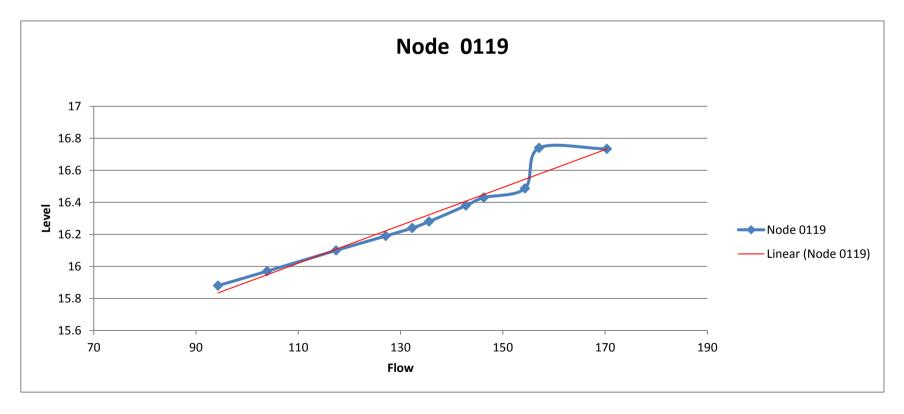
									1 in 100		1 in 100
Node 0118									plus		plus
AEP (%)	20.00%	10.00%	4.00%	2.00%	1.33%	1.00%	0.50%	1.00%	1.00%	0.10%	1.00%
Return Period											
(1inX)	5	10	25	50	75	100	200	100	100	1000	100
Additional CC %	0	0	0	0	0	0	0	20%	35%	0	65%
Flow	84.56	91	100.5	107.5	111.1	113.7	118.9	121.6	127.525	131.9	139.375
level	15.87	15.96	16.08	16.17	16.23	16.27	16.37	16.42	16.483	16.73	16.726





River Great Ouse - Little Barford

									1 in 100		1 in 100
Node 0119									plus		plus
AEP (%)	20.00%	10.00%	4.00%	2.00%	1.33%	1.00%	0.50%	1.00%	1.00%	0.10%	1.00%
Return Period											
(1inX)	5	10	25	50	75	100	200	100	100	1000	100
Additional CC %	0	0	0	0	0	0	0	20%	35%	0	65%
Flow	94.3	103.9	117.4	127.1	132.3	135.6	142.8	146.3	154.325	157.1	170.375
level	15.88	15.97	16.1	16.19	16.24	16.28	16.38	16.43	16.487	16.74	16.734





River Great Ouse - Little Barford

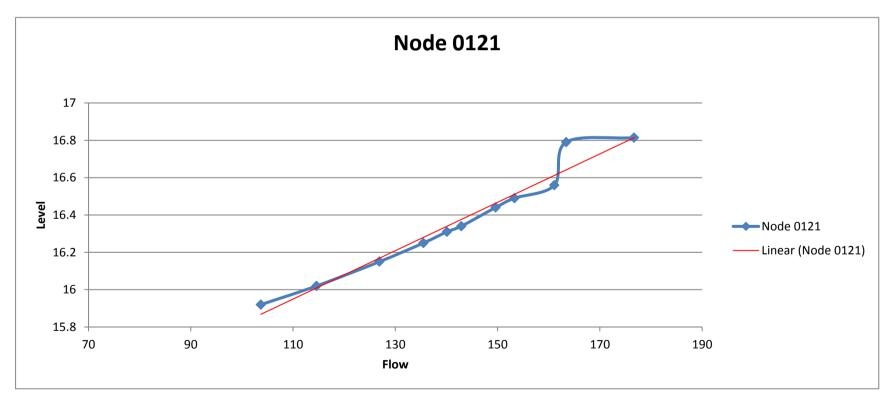
									1 in 100		1 in 100
Node 0120									plus		plus
AEP (%)	20.00%	10.00%	4.00%	2.00%	1.33%	1.00%	0.50%	1.00%	1.00%	0.10%	1.00%
Return Period											
(1inX)	5	10	25	50	75	100	200	100	100	1000	100
Additional CC %	0	0	0	0	0	0	0	20%	35%	0	65%
Flow	105.5	116.8	130.2	139.8	144.8	148	154.6	157.6	164.800	168	179.200
level	15.89	15.98	16.11	16.2	16.26	16.29	16.39	16.44	16.482	16.75	16.711





River Great Ouse - Little Barford

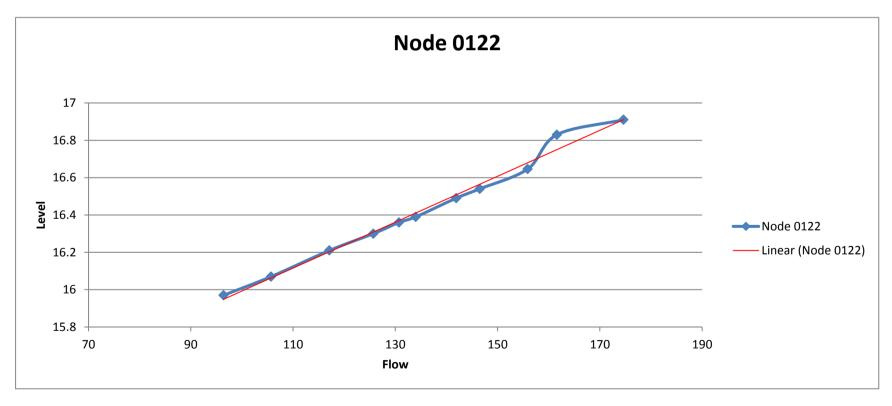
									1 in 100		1 in 100
Node 0121									plus		plus
AEP (%)	20.00%	10.00%	4.00%	2.00%	1.33%	1.00%	0.50%	1.00%	1.00%	0.10%	1.00%
Return Period											
(1inX)	5	10	25	50	75	100	200	100	100	1000	100
Additional CC %	0	0	0	0	0	0	0	20%	35%	0	65%
Flow	103.7	114.6	126.9	135.5	140.1	142.9	149.6	153.3	161.100	163.4	176.700
level	15.92	16.02	16.15	16.25	16.31	16.34	16.44	16.49	16.560	16.79	16.814





River Great Ouse - Little Barford

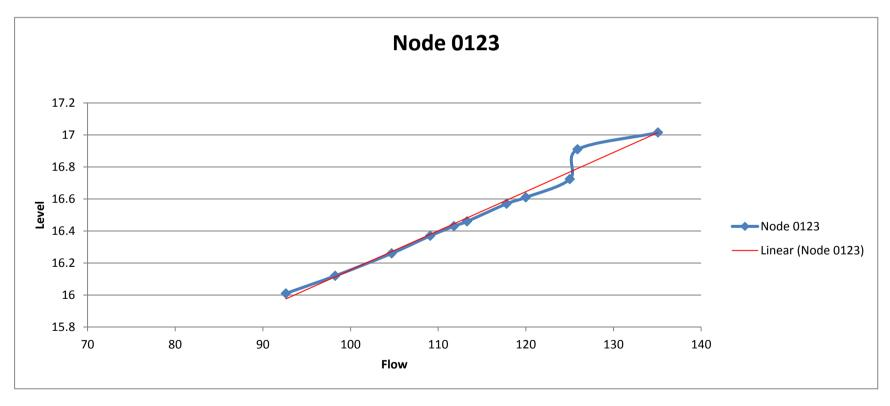
									1 in 100		1 in 100
Node 0122									plus		plus
AEP (%)	20.00%	10.00%	4.00%	2.00%	1.33%	1.00%	0.50%	1.00%	1.00%	0.10%	1.00%
Return Period											
(1inX)	5	10	25	50	75	100	200	100	100	1000	100
Additional CC %	0	0	0	0	0	0	0	20%	35%	0	65%
Flow	96.41	105.7	117.1	125.7	130.7	134	141.9	146.5	155.875	161.6	174.625
level	15.97	16.07	16.21	16.3	16.36	16.39	16.49	16.54	16.646	16.83	16.910





River Great Ouse - Little Barford

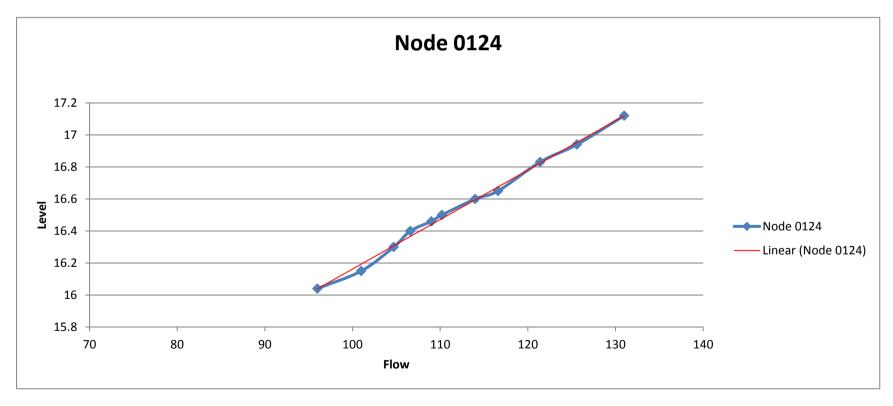
									1 in 100		1 in 100
Node 0123									plus		plus
AEP (%)	20.00%	10.00%	4.00%	2.00%	1.33%	1.00%	0.50%	1.00%	1.00%	0.10%	1.00%
Return Period											
(1inX)	5	10	25	50	75	100	200	100	100	1000	100
Additional CC %	0	0	0	0	0	0	0	20%	35%	0	65%
Flow	92.63	98.26	104.7	109.1	111.8	113.3	117.8	120	125.025	125.9	135.075
level	16.01	16.12	16.26	16.37	16.43	16.46	16.57	16.61	16.724	16.91	17.015





River Great Ouse - Little Barford

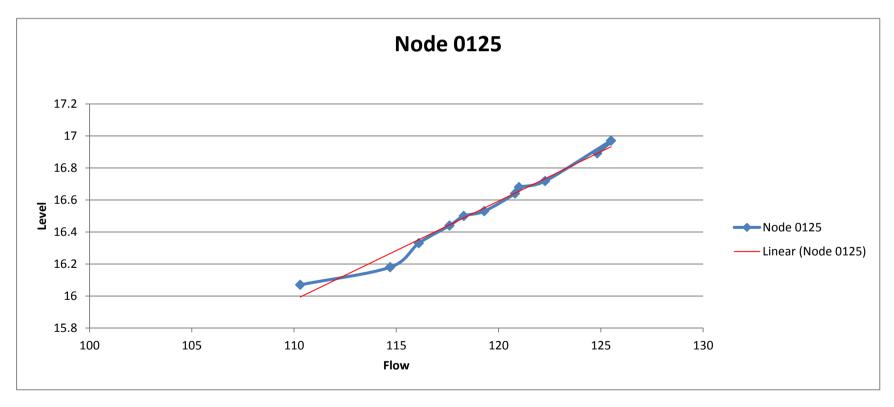
									1 in 100		1 in 100
Node 0124									plus		plus
AEP (%)	20.00%	10.00%	4.00%	2.00%	1.33%	1.00%	0.50%	1.00%	1.00%	0.10%	1.00%
Return Period											
(1inX)	5	10	25	50	75	100	200	100	100	1000	100
Additional CC %	0	0	0	0	0	0	0	20%	35%	0	65%
Flow	95.99	101	104.7	106.6	109	110.2	114	116.6	121.400	125.6	131.000
level	16.04	16.15	16.3	16.4	16.46	16.5	16.6	16.65	16.831	16.94	17.120





River Great Ouse - Little Barford

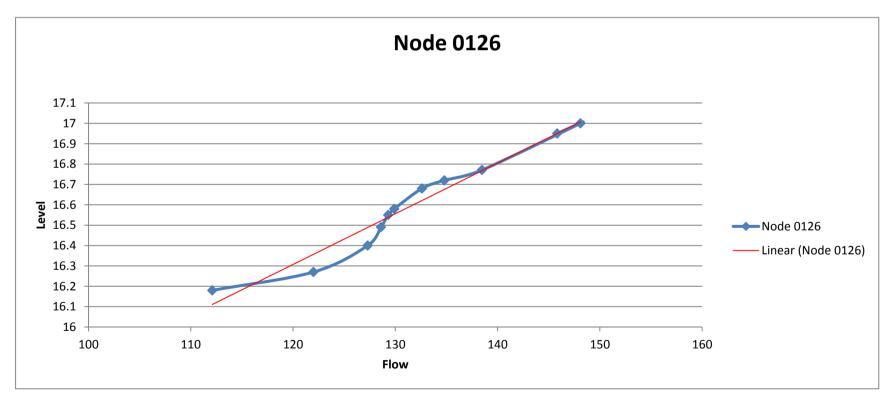
									1 in 100		1 in 100
Node 0125									plus		plus
AEP (%)	20.00%	10.00%	4.00%	2.00%	1.33%	1.00%	0.50%	1.00%	1.00%	0.10%	1.00%
Return Period											
(1inX)	5	10	25	50	75	100	200	100	100	1000	100
Additional CC %	0	0	0	0	0	0	0	20%	35%	0	65%
Flow	110.3	114.7	116.1	117.6	118.3	119.3	120.8	121	122.275	125.5	124.825
level	16.07	16.18	16.33	16.44	16.5	16.53	16.64	16.68	16.718	16.97	16.891





River Great Ouse - Little Barford

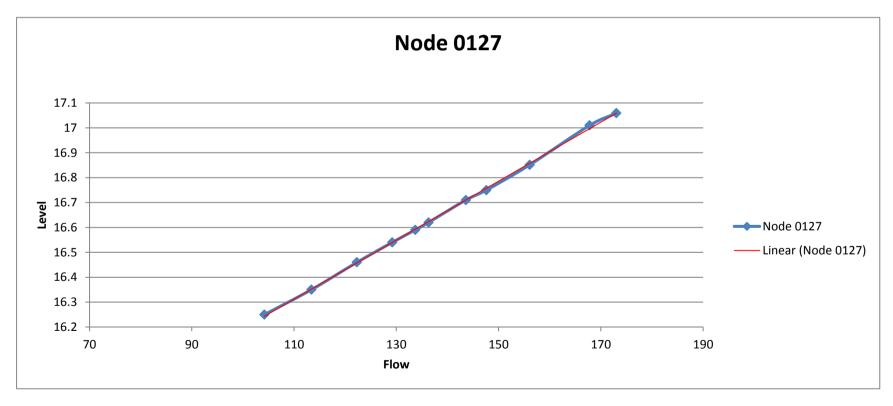
									1 in 100		1 in 100
Node 0126									plus		plus
AEP (%)	20.00%	10.00%	4.00%	2.00%	1.33%	1.00%	0.50%	1.00%	1.00%	0.10%	1.00%
Return Period											
(1inX)	5	10	25	50	75	100	200	100	100	1000	100
Additional CC %	0	0	0	0	0	0	0	20%	35%	0	65%
Flow	112.1	122	127.3	128.6	129.3	129.9	132.6	134.8	138.475	148.1	145.825
level	16.18	16.27	16.4	16.49	16.55	16.58	16.68	16.72	16.771	17	16.950





River Great Ouse - Little Barford

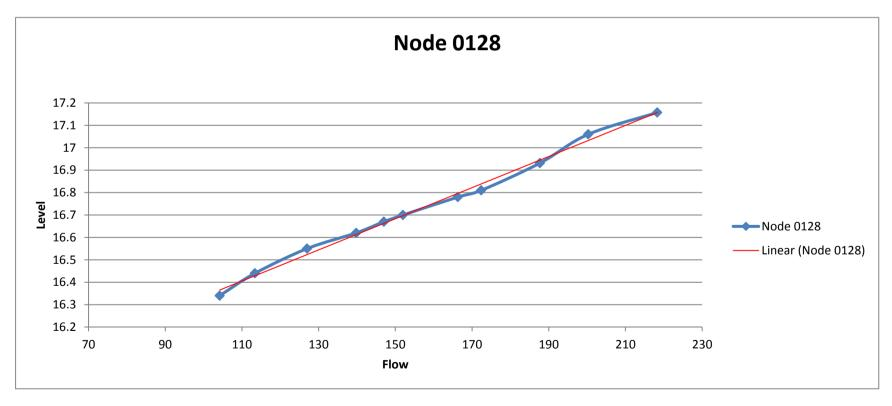
									1 in 100		1 in 100
Node 0127									plus		plus
AEP (%)	20.00%	10.00%	4.00%	2.00%	1.33%	1.00%	0.50%	1.00%	1.00%	0.10%	1.00%
Return Period											
(1inX)	5	10	25	50	75	100	200	100	100	1000	100
Additional CC %	0	0	0	0	0	0	0	20%	35%	0	65%
Flow	104.2	113.4	122.3	129.2	133.7	136.3	143.6	147.6	156.075	167.8	173.025
level	16.25	16.35	16.46	16.54	16.59	16.62	16.71	16.75	16.851	17.01	17.059





River Great Ouse - Little Barford

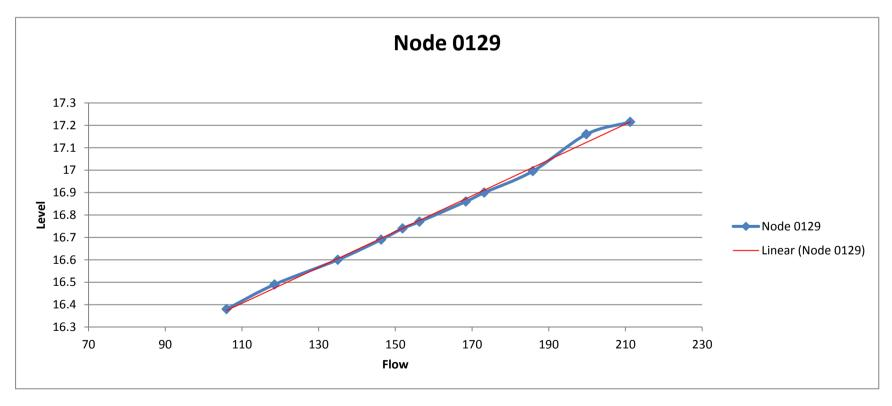
									1 in 100		1 in 100
Node 0128									plus		plus
AEP (%)	20.00%	10.00%	4.00%	2.00%	1.33%	1.00%	0.50%	1.00%	1.00%	0.10%	1.00%
Return Period											
(1inX)	5	10	25	50	75	100	200	100	100	1000	100
Additional CC %	0	0	0	0	0	0	0	20%	35%	0	65%
Flow	104.2	113.4	127	139.8	147	152	166.3	172.4	187.700	200.3	218.300
level	16.34	16.44	16.55	16.62	16.67	16.7	16.78	16.81	16.931	17.06	17.158





River Great Ouse - Little Barford

									1 in 100		1 in 100
Node 0129									plus		plus
AEP (%)	20.00%	10.00%	4.00%	2.00%	1.33%	1.00%	0.50%	1.00%	1.00%	0.10%	1.00%
Return Period											
(1inX)	5	10	25	50	75	100	200	100	100	1000	100
Additional CC %	0	0	0	0	0	0	0	20%	35%	0	65%
Flow	106	118.5	135	146.3	151.9	156.3	168.4	173.2	185.875	199.8	211.225
level	16.38	16.49	16.6	16.69	16.74	16.77	16.86	16.9	16.996	17.16	17.215





APPENDIX F

Title: SURFACE WATER STRATEGY

Project: Alington Estate, Little Barford, Bedfordshire The Executors of the Late Nigel Alington

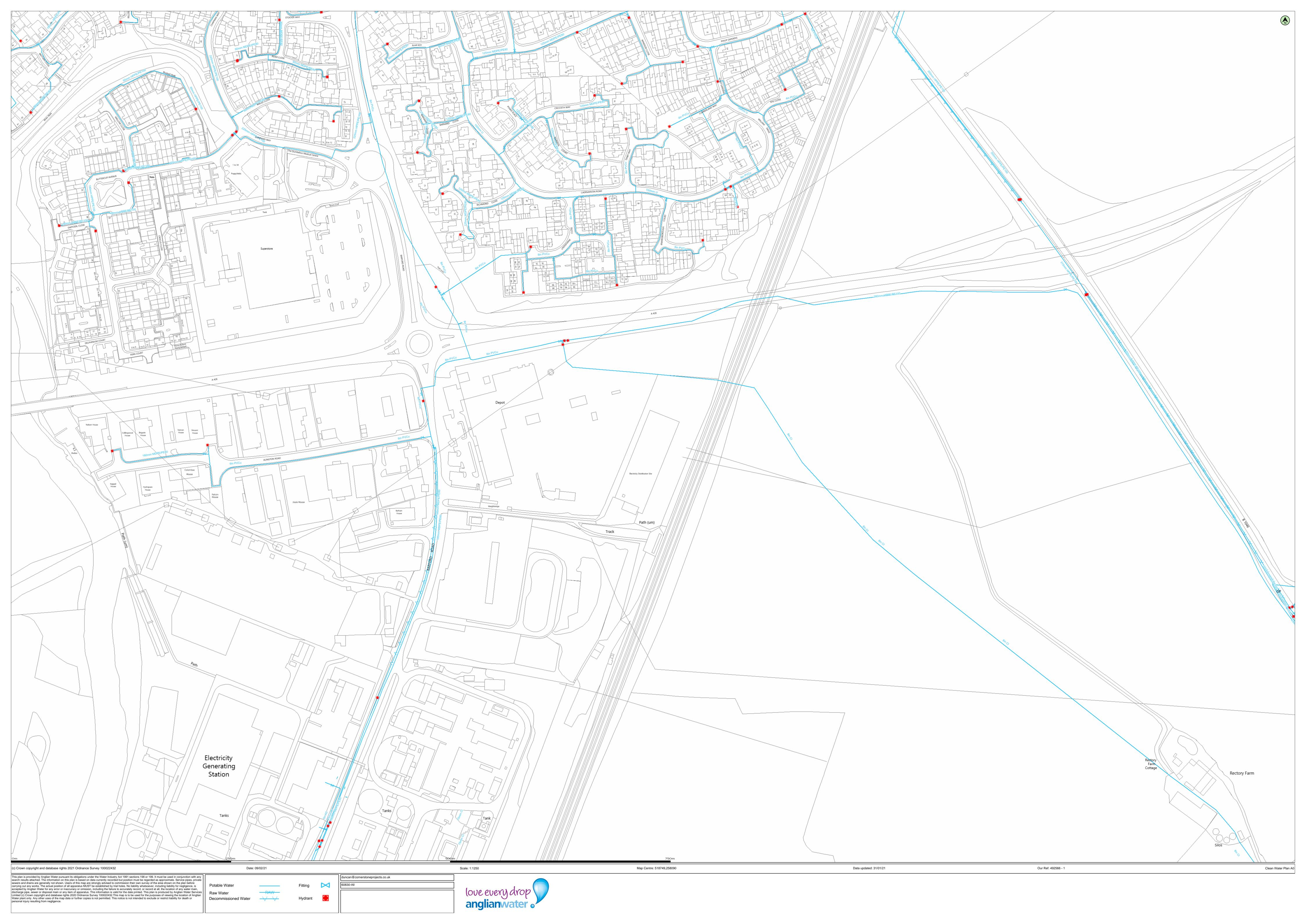
Project no: 60830 Client:

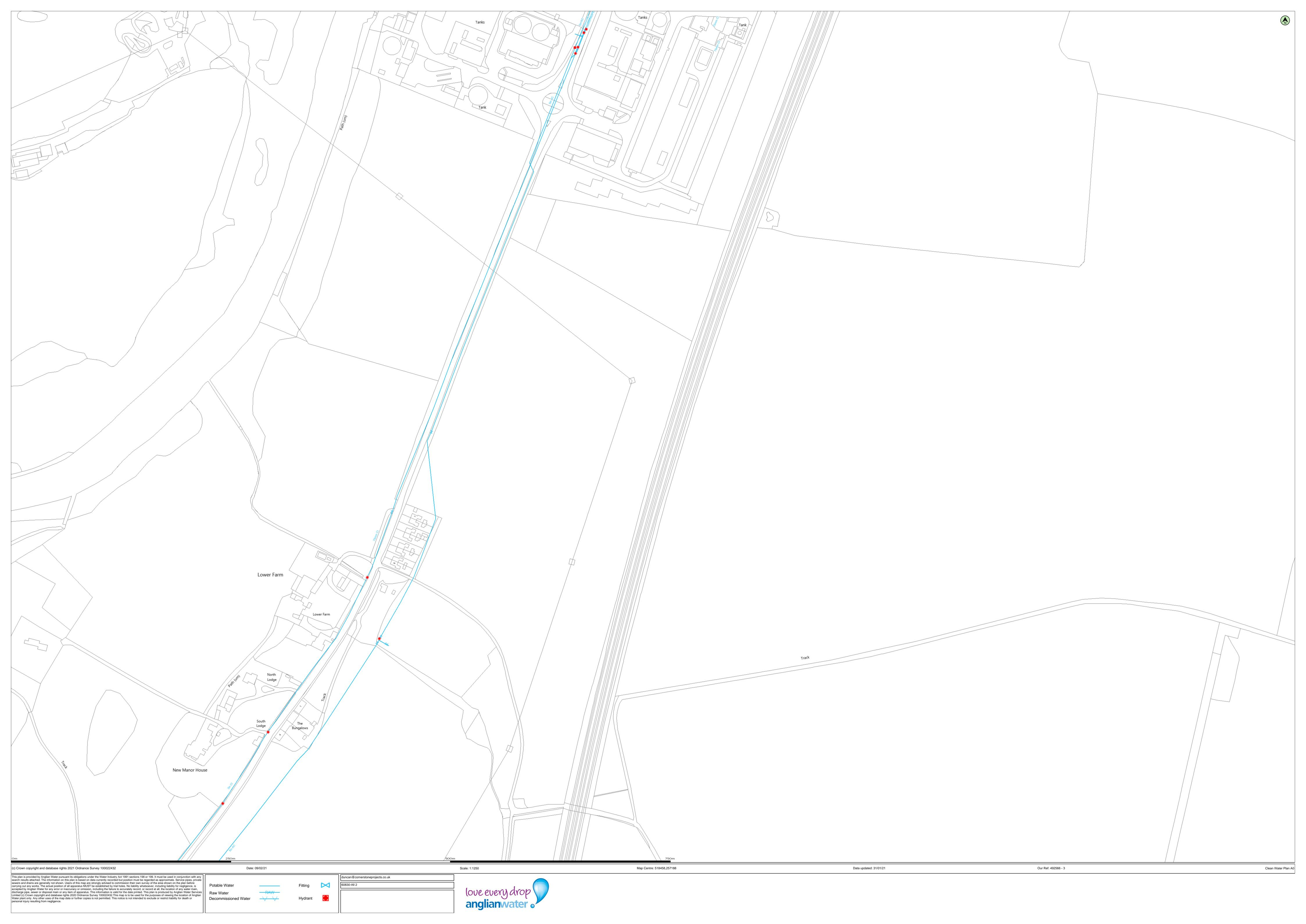


WATER

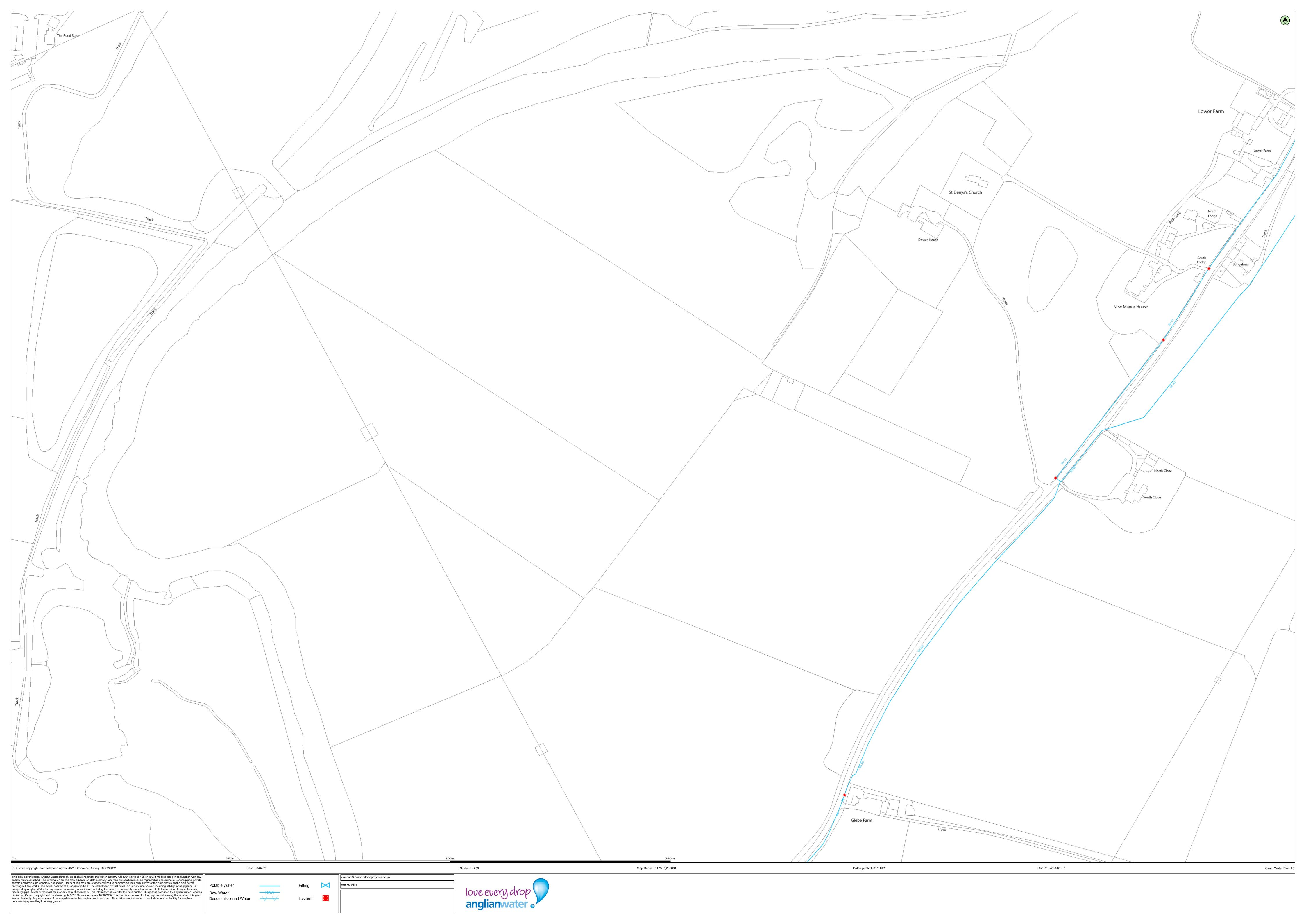
91 Market Street Hoylake Wirral CH47 5AA Tel. 0151 632 5142 enquiries@cornerstoneprojects.co.uk www.cornerstoneprojects.co.uk VAT Reg. No. 851 4941 19

Company No. 5132353















Post



map area



There are no assets within this map area





Abbotsley Golf and Hotel There are no There are no assets within this map area











There are no assets within this

There are no assets within this map area

Ordnance Survey © Crown Copyright, 1000 (8507 There are no assets within this

map area

map area

There are no assets within this map area

Ordnance Survey @ Grown Copyright, 100018507 There are no assets within this

map area

Ordnance Survey © Crown Copyright, 100018507

Ordnance Survey © Cr There are no

Ordnance Survey © Crown Copyright, 100018507

Ordnance Survey @ Grown Copyright, 100018507

There are no assets within this

map area

map area

There are no assets within this

map area

Ordnance Survey © Crown Copyright, 100018507

There are no assets within this

map area

Ordnance Survey © Crown Copyright, 100018507

map area

There are no assets within this

Ordnance Survey © Crown Copyright, 100018507

There are no assets within this

map area

There are no assets within this

map area

Ordnance Survey © Cr There are no

Ordnance Survey @ Crown Copyright, 100018507

map area

Ordnance Survey @ Crown Copyright, 100018507 There are no assets within this There are no assets within this

dat

Ordnance Survey @ Crown Copyright, 100018507 Ordnance Survey © Crown Copyright, 100018507 There are no assets within this There are no assets within this map area map area

Ordnance Survey @ Orown Copyright, 00018507 There are no assets within this map area

Ordnance Survey @ Crown Copyright, 100018507

There are no assets within this

Ordnance Survey © Cr There are no

Ordnance Survey @ Crown Copyright, 100018507

Ordnance Survey © Crown Copyright, 100018507 There are no assets within this There are no assets within this map area map area

Ordnance Survey © Crown Copyright, 100018507 There are no assets within this

map area

Ordnance Survey © Crown Copyright, 100018507

There are no assets within this

map area

El Sub Sta

There are no assets within this map area

Ordnance Survey © Crown Copyright, 100018507

Ordnance Survey & Crown Copyright, 100018507

There are no assets within this

map area

Abbotsley Country Homes

Ordnance Survey © Cr There are no

Ordnance Survey © Crown Copyright, 100018507 Ordnance Survey © Crown Copyright, 100018507 There are no assets within this There are no assets within this map area map area

Ordnance Survey @ Crown Copyright, 100018507 There are no assets within this map area

Ordnance Survey © Crown Copyright, 100018507 There are no assets within this map area

Ordnance Survey © Crown Copyright, 100018507 There are no assets within this map area

Ordnance Survey @ Crown Copyright, 100018507

There are no assets within this

map area

Ordnance Survey © Cr There are no

Ordnance Survey © Crown Copyright, 100018507

There are no assets within this map area

Ordnance Survey © Crown Copyright, 100018507 Ordnance Survey © Crown Copyright, 100018507

> There are no assets within this map area

Ordnance Survey © Crown Copyright, 100018507

There are no assets within this map area

Ordnance Survey © Crown Copyright, 100018507

There are no assets within this map area

Ordnance Survey @ Crown Copyright, 100018507

Ordnance Survey © Cr There are no assets within this There are no map area

Ordnance Survey © Crown Copyright, 100018507

There are no assets within this map area

Ordnance Survey © Crown Copyright, 100018507

There are no assets within this

map area

There are no assets within this map area

Ordnance Survey © Crown Copyright, 100018507

There are no assets within this map area

Ordnance Survey © Crown Copyright, 109018507 There are no assets within this map area

Ordnance Survey © Crown Copyright, 100018507 There are no assets within this map area

Ordnance Survey @ Crown Copyright, 100018507

There are no assets within this map area

There are no

Ordnance Survey © Cr

Ordnance Survey © Cr

There are no

Ordnance Survey © Cr

There are no

Ordnance Survey © Cr

There are no

Ordnance Survey © Crown Copyright, 100018507

There are no assets within this map area

Ordnance Survey © Crown Copyright, 100018507

There are no assets within this

map area

Ordnance Survey © Crown Copyright, 100018507 There are no assets within this

map area

Ordnance Survey @ Crown Copyright, 100018507

There are no assets within this

map area

There are no assets within this map area

Ordnance Survey @ Crown Copyright, 100018507

Ordnance Survey © Crown Copyright, 100018507

There are no assets within this

map area

Ordnance Survey © Crown Copyright, 109018507 There are no assets within this

map area

Ordnance Survey © Crown Copyright, 100018507

Ordnance Survey © Crown Copyright, 100018507

There are no assets within this

map area

There are no assets within this map area

Ordnance Survey @ Crown Copyright, 100018507

There are no assets within this

map area

Ordnance Survey © Crown Copyright, 100018507 There are no assets within this map area

Ordnance Survey @ Crown Copyright, 100018507/

There are no assets within this

map area

Ordnance Survey © Crown Copyright, 100018507 There are no assets within this map area

Ordnance Survey © Crown Copyright, 100018507

There are no assets within this

map area

Ordnance Survey @ Crown Copyright, 100018507

There are no assets within this

map area

Ordnance Survey © Crown Copyright, 100018507 There are no assets within this

map area

Ordnance Survey © Crown Copyright, 100018507 There are no assets within this map area

Ordnance Survey @ Crown Copyright, 100018507 There are no assets within this

map area

Ordnance Survey © Crown Copyright, 100018507 There are no assets within this

map area

Ordnance Survey © Crown Copyright, 100018507

There are no assets within this

map area

There are no assets within this map area

Ordnance Survey © Crown Copyright, 100018507

Ordnance Survey @ Crown Copyright, 100018507 There are no assets within this map area

Ordnance Survey © Crown Copyright, 100018507

There are no assets within this map area

Ordnance Survey © C There are no

Crown copyright and database rights 2021 Ordnance Survey 100019209 Data updated: 31/01/21 Potable Water Raw Water

Please note: Not all fittings are shown on the map

Decommissioned Water

duncan@cornerstoneprojects.co.uk

This plan is provided by Anglian Water for any error or inaccuracy or omission, including the failure to accurately record, or record at all, the location of any water main, discharge pipe, sewer or disposal main or any item of apparatus. This information is valid for the accurately record, or record at all, the location of any water main, discharge pipe, sewer or disposal main or any item of apparatus. This information is valid for the accurately record, or record at all, the location of any water main, discharge pipe, sewer or disposal main or any item of apparatus. This information is valid for the accurately record, or record at all, the location of any water main, discharge pipe, sewer or disposal main or any item of apparatus. This information is valid for the accurately record, or record at all, the location of any water main, discharge pipe, sewer or disposal main or any item of apparatus. This information is valid for the accurately record, or record at all, the location of any water main, discharge pipe, sewer or disposal main or any item of apparatus. This information is valid for the accurately record, or record at all, the location of any water main, discharge pipe, sewer or disposal main or any item of apparatus. This information is valid for the accurately record, or record at all, the location of any water main, discharge pipe, sewer or disposal main or any item of accurately record, or record at all, the location of any water main, discharge pipe, sewer or disposal main or any item of accurately record, or record at all, the location of any water main, discharge pipe, sewer or disposal main or any item of accurately record, or record at all, the location of any water main, discharge pipe, sewer or disposal main or any item of accurately record, or record at all, the location of any water main, discharge pipe, sewer or disposal main or any item of accurately record, or record at all, the location of any water main or any item of a curately record, or record at all, the location of any water main

Ordnance Survey @ Crown Copyright, 100018507

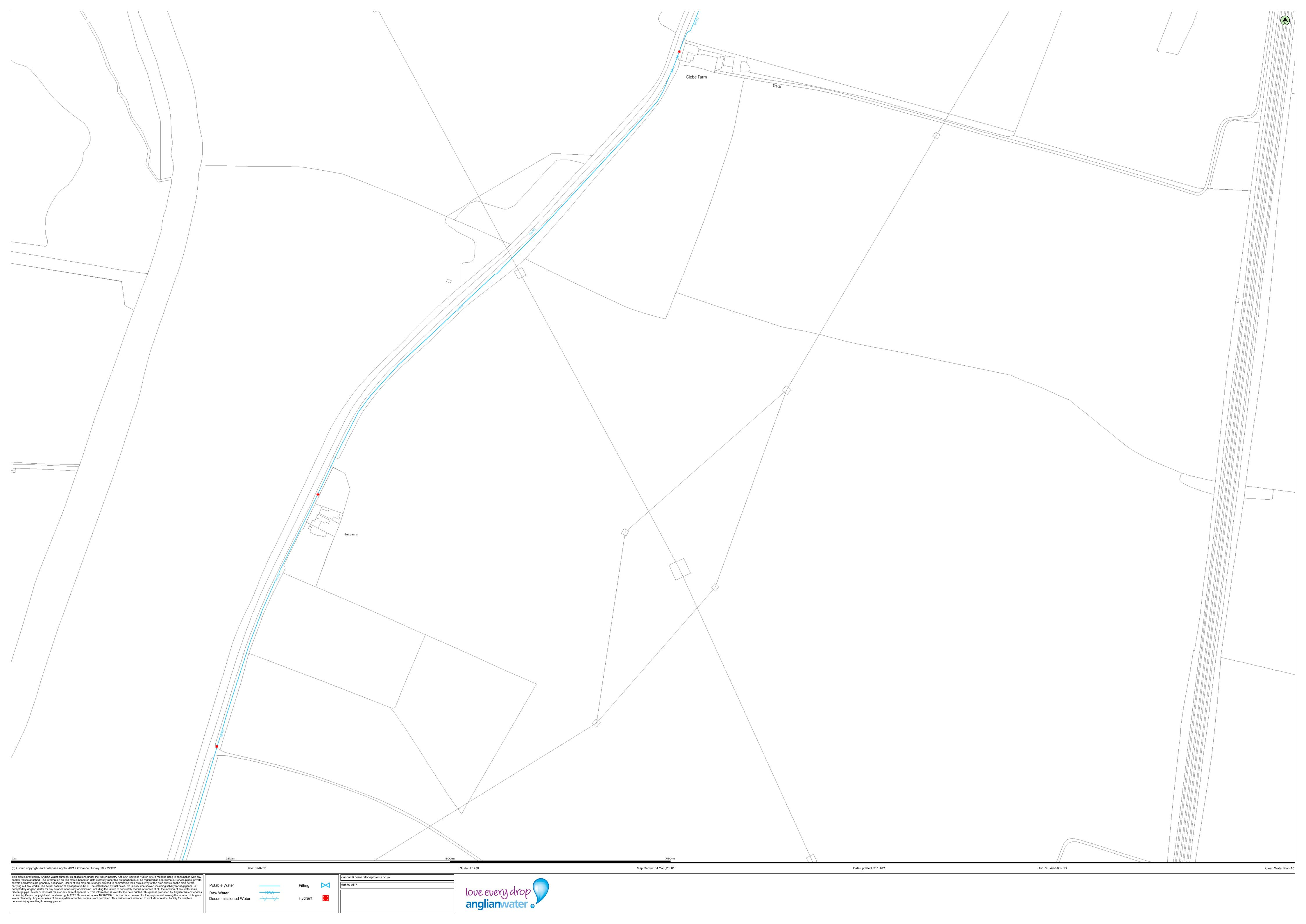
There are no assets within this

map area

Map Centre: 519960.256418 Our Ref: 492566 - 11

60830-All 6

anglianwater





There are no assets within this map area



There are no assets within this map area



There are no assets within this map area



There are no assets within this

map area

Ordnance Survey © Crown Copyright, 100018507 There are no assets within this

map area

Ordnance Survey © Crown Copyright, 100018507

There are no assets within this

map area



Ordnance Survey © Crown Copyright, 100018507

There are no assets within this

map area

Ordnance Survey © Crown Copyright, 100018507

There are no assets within this

map area

Ordnance Survey © Crown Copyright, 100018507

There are no assets within this

map area

There are no assets within this

There are no assets within this map area

Ordnance Survey © Crown Copyright, 100018507

Ordnance Survey © Crown Copyright, 100018507

There are no assets within this map area

Ordnance Survey © Crown Copyright, 100018507

There are no assets within this map area

Ordnance Survey © Crown Copyright, 100018507

There are no assets within this

Ordnance Survey © Crown Copyright, 100018507 There are no assets within this map area map area

Ordnance Survey © Crown Copyright, 100018507

There are no assets within this map area

Ordnance Survey © Crown Copyright, 1,00018507

There are no assets within this

map area

Ordnance Survey @ Crown Copyright, 100018507 There are no assets within this map area

Ordnance Survey © Crown Copyright, 100018507

There are no assets within this

map area

Ordnance Survey © Crown Copyright, 100018507

There are no assets within this

map area

Ordnance Survey © Crown Copyright, 100018507 There are no assets within this Ordnance Survey © Crown Copyright, 100018507

There are no assets within this map area

Ordnance Survey © Crown Copyright, 100018507

There are no assets within this

map area

Ordnance Survey © Crown Copyright, 100018507 There are no assets within this

map area

Ordnance Survey © Crown Copyright, 100018507 There are no assets within this map area

There are no assets within this map area

Ordnance Survey © Crown Copyright, 100018507

Ordnance Survey © Crown Copyright, 100018507

Ordnance Survey © Crown Copyright, 100018507

There are no assets within this map area

There are no assets within this map area

Ordnance Survey @ Crown Copyright, 100018507

There are no assets within this

map area

There are no assets within this

map area

Ordnance Survey © Crown Copyright, 100018507

Ordnance Survey © Crown Copyright, 100018507

There are no assets within this

map area

There are no assets within this

map area

Ordnance Survey © Crown Copyright, 100018507

There are no assets within this map area

Ordnance Survey © Crown Copyright, 100018507

There are no assets within this map area

Ordnance Survey @ Crown Copyright, 100018507

map area

There are no assets within this map area

Ordnance Survey © Crown Copyright, 100018507

There are no assets within this map area

Ordnance Survey @ Crown Copyright, 100018507

There are no assets within this map area

Ordnance Survey © Crown Copyright, 100018507

There are no assets within this map area

Ordnance Survey © Crown Copyright, 100018507

There are no assets within this map area

Ordnance Survey © Crown Copyright, 100018507

There are no assets within this

map area

Ordnance Survey © Crown Copyright, 100018507

Ordnance Survey @ Crown Copyright, 100018507

There are no assets within this

map area

Ordnance Survey © Crown Copyright, 100018507

Ordnance Survey © Crown Copyright, 100018507

There are no assets within this

map area

There are no assets within this

map area

Ordnance Survey © Crown Copyright, 100018507

There are no assets within this

map area

Ordnance Survey © Crown Copyright, 100018507

There are no assets within this

map area

Ordnance Survey © Crown Copyright, 100018507

There are no assets within this

map area

Ordnance Survey © Crown Copyright, 100018507

There are no assets within this map area

Ordnance Survey © Crown Copyright, 100018507

There are no assets within this

map area

Ordnance Survey © Crown Copyright, 100018507 There are no assets within this

map area

Ordnance Survey © Crown Copyright, 100018507

Ordnance Survey © Crown Copyright, 100018507

There are no assets within this

map area

There are no assets within this

map area

Ordnance Survey © Crown Copyright, 100018507

There are no assets within this map area

Ordnance Survey © Crown Copyright, 100018507

Ordnance Survey © Crown Copyright, 100018507

There are no assets within this

map area

There are no assets within this

map area

Ordnance Survey © Crown Copyright, 100018507 There are no assets within this

Ordnance Survey © Crown Copyright, 100018507

Ordnance Survey © Crown Copyright, 100018507

Ordnance Survey © Crown Copyright, 100018507

There are no assets within this

map area

There are no assets within this

map area

There are no assets within this

map area

map area

Ordnance Survey © Crown Copyright, 100018507 There are no assets within this map area

Ordnance Survey © Crown Copyright, 100018507

Ordnance Survey © Crown Copyright, 100018507

There are no assets within this

map area

There are no assets within this

map area

Ordnance Survey © Crown Copyright, 100018507

There are no assets within this map area

Ordnance Survey © Crown Copyright, 100018507 There are no assets within this

map area

Ordnance Survey © Crown Copyright, 100018507

Ordnance Survey © Crown Copyright, 100018507 There are no assets within this

Ordnance Survey © Crown Copyright, 100018507 There are no assets within this map area

Ordnance Survey © Crown Copyright, 100018507 There are no assets within this

map area

Ordnance Survey © Crown Copyright, 100018507 There are no assets within this map area

Ordnance Survey © Crown Copyright, 100018507

There are no assets within this

map area

Ordnance Survey © Crown Copyright, 100018507

There are no assets within this map area

Ordnance Survey @ Crown Copyright, 100018507

There are no assets within this

map area

There are no assets within this

Ordnance Survey © Crown Copyright, 100018507

There are no assets within this

Ordnance Survey © Crown Copyright, 100018507 There are no assets within this map area

Ordnance Survey © Crown Copyright, 100018507

There are no assets within this

(c) Crown copyright and database rights 2021 Ordnance Survey 100022432

There are no assets within this

map area

Ordnance Survey © Crown Copyright, 100018507

There are no assets within this

map area

Ordnance Survey © Crown Copyright, 100018507 There are no assets within this

There are no assets within this

Ordnance Survey © Crown Copyright, 100018507

Ordnance Survey © Crown Copyright, 100018507 There are no assets within this

Map Centre: 518986,255611

There are no assets within this

Ordnance Survey © Crown Copyright, 100018507

Data updated: 31/01/21

Ordnance Survey © Crown Copyright, 100018507

Ordnance Survey © Crown Copyright, 100018507

This plan is provided by Anglian Water pursuant its obligations under the Water Industry Act 1991 sections 198 or 199. It must be used in conjunction with any search results attached. The information on this plan is based on data currently recorded but position must be regarded as approximate. Service pipes, private sewers and drains are generally not shown. Users of this map are strongly advised to commission their own survey of the area shown on the plan before carrying out any works. The actual position of all apparatus MUST be established by trial holes. No liability whatsoever, including liability for negligence, is accepted by Anglian Water for any error or inaccuracy or omission, including the failure to accurately record, or record at all, the location of any water main, discharge pipe, sewer or disposal main or any item of apparatus. This information is valid for the date printed. This plan is produced by Anglian Water Services imited (c) Crown copyright and database rights 2020 Ordnance Survey 100022432. This map is to be used for the purposes of viewing the location of Anglian Water plant only. Any other uses of the map data or further copies is not permitted. This notice is not intended to exclude or restrict liability for death or personal injury resulting from negligence.

Decommissioned Water

Date: 09/02/21

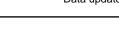
duncan@cornerstoneprojects.co.uk



Scale: 1:1250









map area



Ordnance Survey © Crown Copyright, 100018507 There are no assets within this

map area



There are no assets within this

map area



There are no assets within this

map area



There are no assets within this

map area



There are no assets within this map area



Ordnance Survey © Cr There are no



There are no assets within this map area

Ordnance Survey © Crown Copyright, 100018507

There are no assets within this map area

There are no assets within this map area

Ordnance Survey © Crown Copyright, 100018507



There are no assets within this map area



There are no assets within this

map area



There are no assets within this

map area

Ordnance Survey © Cr

There are no

Ordnance Survey © Crown Copyright, 100018507

There are no assets within this map area

Ordnance Survey © Crown Copyright, 100018507

There are no assets within this map area

Ordnance Survey © Crown Copyright, 100018507 There are no assets within this map area

Ordnance Survey © Crown Copyright, 100018507 There are no assets within this map area

Ordnance Survey © Crown Copyright, 100018507 There are no assets within this map area

Ordnance Survey © Crown Copyright, 100018507 There are no assets within this

map area

Ordnance Survey © Cr

There are no

There are no assets within this map area

Ordnance Survey © Crown Copyright, 100018507

Ordnance Survey @ Crown Copyright, 100018507

There are no assets within this map area

There are no assets within this map area

Ordnance Survey © Crown Copyright, 100018507

There are no assets within this map area

Ordnance Survey © Crown Copyright, 100018507

Ordnance Survey © Crown Copyright, 100018507

map area

There are no assets within this

Ordnance Survey @ Crown Copyright, 100018507

There are no assets within this map area

Ordnance Survey © Cr

There are no

Ordnance Survey @ Crown Copyright, 100018507 There are no assets within this

map area

Ordnance Survey © Crown Copyright, 100018507

There are no assets within this map area

There are no assets within this map area

Ordnance Survey @ Crown Copyright, 100018507

Ordnance Survey © Crown Copyright, 100018507

There are no assets within this map area

There are no assets within this map area

Ordnance Survey © Crown Copyright, 100018507

Ordnance Survey @ Crown Copyright, 100018507 There are no assets within this

map area

Ordnance Survey © Cr There are no

Ordnance Survey © Crown Copyright, 100018507 There are no assets within this map area

Ordnance Survey © Crown Copyright, 100018507

There are no assets within this map area

Ordnance Survey © Crown Copyright, 100018507

There are no assets within this map area

Ordnance Survey © Crown Copyright, 100018507

There are no assets within this map area

There are no assets within this map area

Ordnance Survey © Crown Copyright, 100018507

Ordnance Survey @ Crown Copyright, 100018507 There are no assets within this map area

Ordnance Survey © Cr There are no

Ordnance Survey © Cr

There are no

Ordnance Survey © Crown Copyright, 100018507

There are no assets within this map area

Ordnance Survey © Crown Copyright, 100018507 There are no assets within this map area

Ordnance Survey © Crown Copyright, 100018507

Ordnance Survey © Crown Copyright, 100018507

There are no assets within this

map area

There are no assets within this map area

Ordnance Survey © Crown Copyright, 100018507 There are no assets within this map area

Ordnance Survey © Crown Copyright, 100018507

There are no assets within this

map area

Ordnance Survey © Crown Copyright, 100018507 There are no assets within this map area

Ordnance Survey © Crown Copyright, 100018507

There are no assets within this

Ordnance Survey © Crown Copyright, 100018507

There are no assets within this

map area

map area

Ordnance Survey © Crown Copyright, 100018507

There are no assets within this

map area

Ordnance Survey © Crown Copyright, 100018507 There are no assets within this map area

Ordnance Survey © Crown Copyright, 100018507

Highfield Farm

There are no assets within this

map area

Ordnance Survey @ Crown Copyright, 100018507 There are no assets within this map area

Ordnance Survey ®-Cr

Ordnance Survey © Cr

There are no

Ordnance Survey © Cr

There are no

Ordnance Survey © Cr

There are no

Ordnance Survey © C

There are no

There are no Highfield House

Ordnance Survey @ Crown Copyright, 100018507 There are no assets within this

map area

Ordnance Survey © Crown Copyright, 100018507

There are no assets within this

map area

Ordnance Survey © Crown Copyright, 100018507 There are no assets within this map area

Ordnance Survey @ Crown Copyright, 100018507

There are no assets within this

map area

There are no assets within this map area

Ordnance Survey © Crown Copyright, 100018507

Ordnance Survey © Crown Copyright, 100018507

There are no assets within this

map area

Ordnance Survey © Crown Copyright, 100018507

There are no assets within this map area

Ordnance Survey © Crown Copyright, 100018507

There are no assets within this

map area

There are no assets within this map area

Ordnance Survey © Crown Copyright, 100018507

Ordnance Survey @ Crown Copyright, 100018507

There are no assets within this

map area

Ordnance Survey © Crown Copyright, 100018507 There are no assets within this

map area

Ordnance Survey © Crown Copyright, 100018507

There are no assets within this

map area

Ordnance Survey © Crown Copyright, 100018507 There are no assets within this map area

Ordnance Survey @ Crown Copyright, 100018507

There are no assets within this

map area

Ordnance Survey @ Crown Copyright, 100018507

There are no assets within this

map area

There are no assets within this map area

Ordnance Survey © Crown Copyright, 100018507

Ordnance Survey © Crown Copyright, 100018507 There are no assets within this

map area

Ordnance Survey © Crown Copyright, 100018507

There are no assets within this

map area

There are no assets within this map area

Ordnance Survey © Crown Copyright, 100018507

Ordnance Survey © Crown Copyright, 100018507

There are no assets within this

map area

There are no assets within this map area

Ordnance Survey © Crown Copyright, 100018507

Ordnance Survey © Crown Copyright, 100018507

Ordnance Survey © Crown Copyright, 100018507

There are no assets within this

map area

There are no assets within this map area

Crown copyright and database rights 2021 Ordnance Survey 100019209 Data updated: 31/01/21 Potable Water

Please note: Not all fittings are shown on the map

Raw Water

Decommissioned Water

duncan@cornerstoneprojects.co.uk 60830-All 9

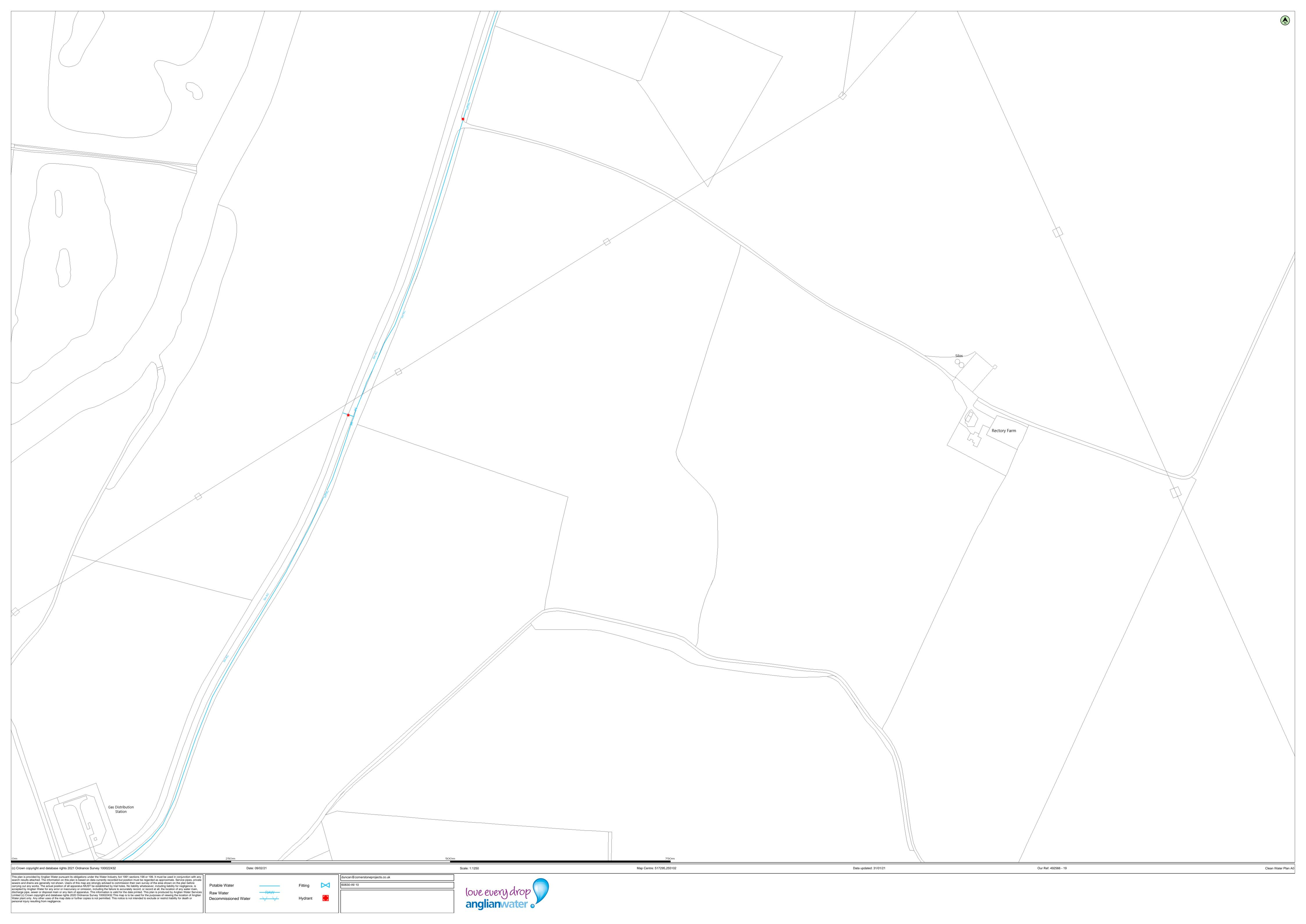
Our Ref: 492566 - 17

Stone Hill Farm

Map Centre: 520173.255481

anglianwate

This plan is provided by Anglian Water pursuant its plan is provided by Anglian Water pursuant its obligation of all apparatus MUST be established by trial holes. No liability whatsoever, including the failure to accurately recorded but position of all apparatus. This information is valid for the pursuant its plan is provided by Anglian Water Service by Anglian Water Service Limited (c) Crown copyright and database rights 2020 Ordnance Survey 100022432. This map data or further copies is not intended to exclude or restrict liability for death or personal injury resulting from negligence.





map area



There are no assets within this map area



There are no assets within this

map area



There are no assets within this

map area

Ordnance Survey © Crown Copyright, 100018507

There are no assets within this

map area



There are no assets within this

map area



There are no assets within this

map area



There are no assets within this

map area



Ordnance Survey © Crown Copyright, 100018507 There are no assets within this

Ordnance Survey © Crown Copyright, 100018507

There are no assets within this map area

Ordnance Survey © Crown Copyright, 1000 18507

There are no assets within this map area

Ordnance Survey © Crown Copyright, 100018507

There are no assets within this map area



There are no assets within this map area



There are no assets within this map area

Ordnance Survey © Crown Copyright, 100018507

There are no assets within this

map area



There are no assets within this map area



There are no assets within this map area

Ordnance Survey © Crown Copyright, 100018507

There are no assets within this

map area



There are no assets within this map area



There are no assets within this map area

Ordnance Survey © Crown Copyright, 100018507

There are no assets within this

map area

Ordnance Survey © Crown Copyright, 100018507 There are no assets within this map area

Ordnance Survey © Crown Copyright, 100018507

There are no assets within this

Ordnance Survey © Crown Copyright, 100018507 There are no assets within this

Ordnance Survey © Crown Copyright, 100018507 There are no assets within this map area

Ordnance Survey & Crown Copyright, 100018507

There are no assets within this

map area

Ordnance Survey © Crown Copyright, 100018507

There are no assets within this

map area

Ordnance Survey @ Crown Copyright, 100018507

Ordnance Survey © Crown Copyright, 100018507

There are no assets within this

map area

There are no assets within this

map area

Ordnance Survey © Crown Copyright, 100018507

There are no assets within this

map area

Ordnance Survey © Crown Copyright, 100018507

Ordnance Survey © Crown Copyright, 100018507

Ordnance Survey © Crown Copyright, 100018507

There are no assets within this

map area

There are no assets within this

map area

Ordnance Survey © Crown Copyright, 100018507

There are no assets within this

map area

There are no assets within this map area

Ordnance Survey © Crown Copyright, 100018507

There are no assets within this map area

Ordnance Survey © Crown Copyright, 100018507

Ordnance Survey © Crown Copyright, 100018507

Ordnance Survey © Crown Copyright, 100018507

There are no assets within this

map area

There are no assets within this

map area

There are no assets within this

map area



Ordnance Survey © Crown Copyright, 100018507

There are no assets within this

map area

There are no assets within this map area

Ordnance Survey © Crown Copyright, 100018507

Ordnance Survey © Crown Copyright, 100018507

Ørdnance Survey © Crown Copyright, 100018507

There are no assets within this

map area

There are no assets within this

map area

There are no assets within this

map area

Ordnance Survey © Crown Copyright, 100018507

There are no assets within this map area

Ordnance Survey © Crown Copyright, 100018507

Ordnance Survey © Crown Copyright, 100018507

There are no assets within this

map area

There are no assets within this

map area

Ordnance Survey © Crown Copyright, 100018507

Ordnance Survey @ Grown Copyright, 100018507

There are no assets within this

map area

There are no assets within this map area

Ordnance Survey © Crown Copyright, 100018597

There are no assets within this map area

map area

Ordnance Survey © Crown Copyright, 100018507 There are no assets within this map area

There are no assets within this map area

Ordnance Survey © Crown Copyright, 100018507

There are no assets within this map area

Ordnance Survey © Crown Copyright, 100018507

There are no assets within this map area

Ordnance Survey © Crown Copyright, 100018507

(c) Crown copyright and database rights 2021 Ordnance Survey 100022432

There are no assets within this

Ordnance Survey © Crown Copyright, 100018507 There are no assets within this

map area

There are no assets within this map area

Ordnance Survey © Crown Copyright, 100018507

There are no assets within this

map area

Ordnance Survey © Crown Copyright, 100018507 There are no assets within this map area

map area

Ordnance Survey © Crown Copyright, 100018507

There are no assets within this

map area

There are no assets within this

There are no assets within this

Ordnance Survey © Crown Copyright, 100018507 There are no assets within this map area

Ordnance Survey © Crown Copyright, 100018507

There are no assets within this

map area

Ordnance Survey © Crown Copyright, 100018507

There are no assets within this map area

Ordnance Survey Crown Copyright, 100018507

Ordnance Survey © Crown Copyright, 100018507

There are no assets within this

map area

Ordnance Survey © Crown Copyright, 100018507 There are no assets within this map area

Ordnance Survey © Crown Copyright, 100018507

There are no assets within this

map area

Ordnance Survey © Crown Copyright, 100018507

Ordnance Survey © Crown Copyright, 100018507 There are no assets within this Ordnance Survey © Crown Copyright, 100018507

There are no assets within this map area

Ordnance Survey © Crown Copyright, 100018507

There are no assets within this map area

Ordnance Survey @ Crown Copyright, 100018507

Ordnance Survey © Crown Copyright, 100018507

There are no assets within this

map area

There are no assets within this map area

Ordnance Survey © Crown Copyright, 100018507 There are no assets within this Ordnance Survey © Crown Copyright, 100018507

There are no assets within this

Ordnance Survey © Crown Copyright, 100018507

There are no assets within this

Scale: 1:1250

Ordnance Survey © Crown Copyright, 100018507

There are no assets within this

Map Centre: 518638,254986

Ordnance Survey © Crown Copyright, 100018507

Ordnance Survey © Crown Copyright, 100018507

Ordnance Survey @ Crown Copyright, 100018507

There are no assets within this

map area

man area

Ordnance Survey © Crown Copyright, 100018507

Ordnance Survey © Crown Copyright, 100018507

There are no assets within this

map area

There are no assets within this

Ordnance Survey © Crown Copyright, 100018507

There are no assets within this

map area

There are no assets within this man area

This plan is provided by Anglian Water pursuant its obligations under the Water Industry Act 1991 sections 198 or 199. It must be used in conjunction with any search results attached. The information on this plan is based on data currently recorded but position must be regarded as approximate. Service pipes, private sewers and drains are generally not shown. Users of this map are strongly advised to commission their own survey of the area shown on the plan before carrying out any works. The actual position of all apparatus MUST be established by trial holes. No liability whatsoever, including liability for negligence, is accepted by Anglian Water for any error or inaccuracy or omission, including the failure to accurately record, or record at all, the location of any water main, discharge pipe, sewer or disposal main or any item of apparatus. This information is valid for the date printed. This plan is produced by Anglian Water Services imited (c) Crown copyright and database rights 2020 Ordnance Survey 100022432. This map is to be used for the purposes of viewing the location of Anglian Water plant only. Any other uses of the map data or further copies is not permitted. This notice is not intended to exclude or restrict liability for death or personal injury resulting from negligence.


Decommissioned Water

Date: 09/02/21

duncan@cornerstoneprojects.co.uk





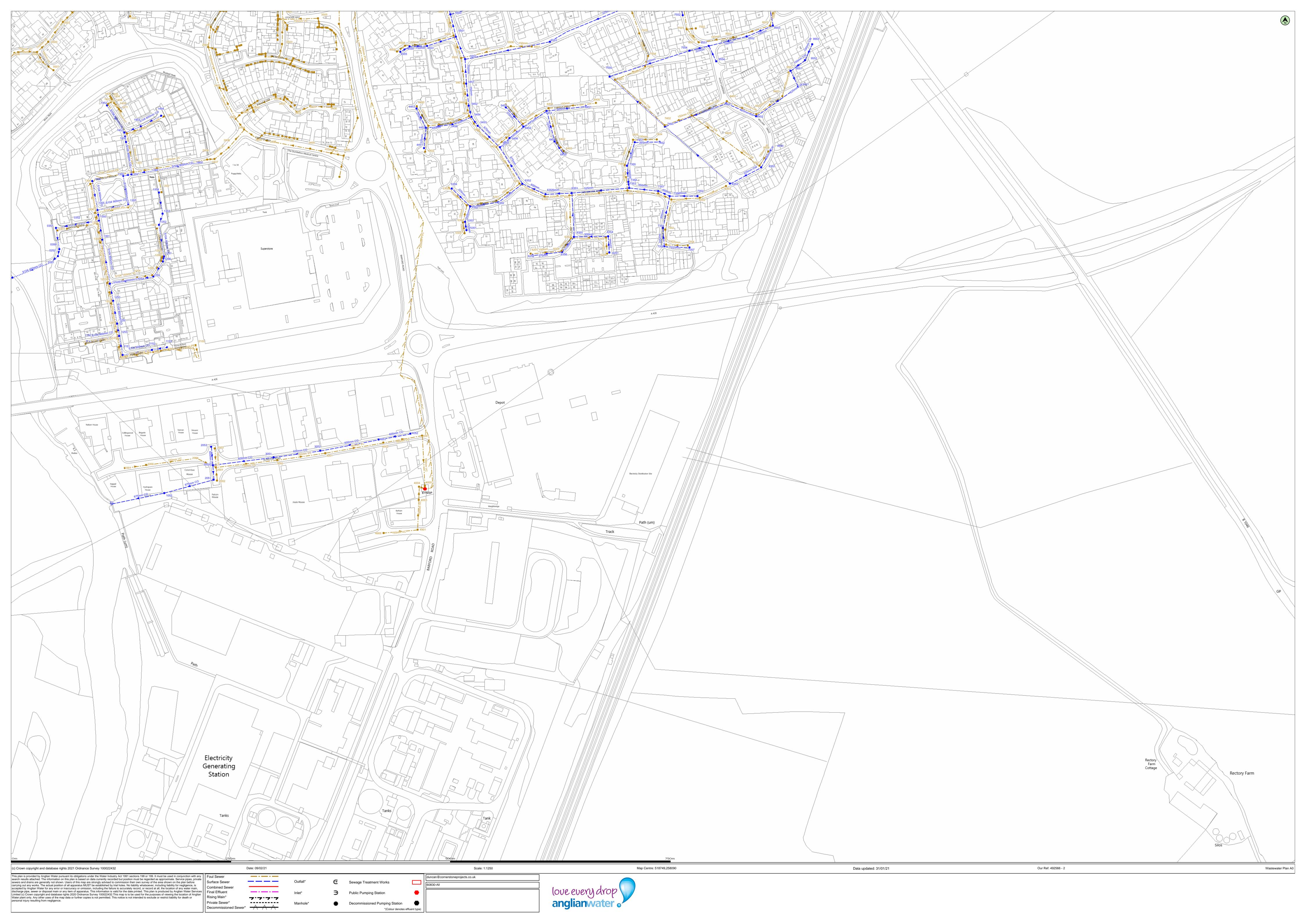




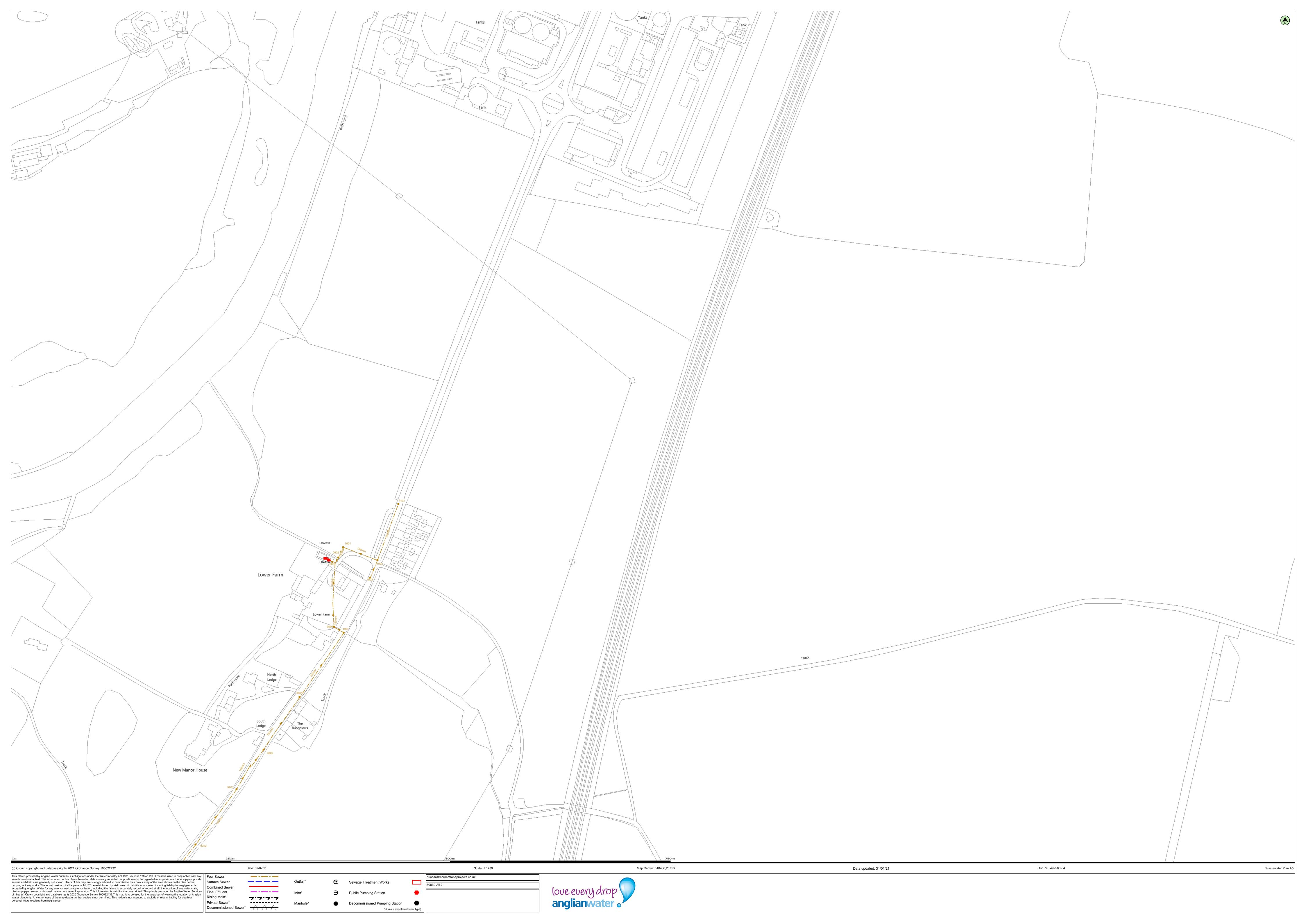
SEWER

91 Market Street Hoylake Wirral CH47 5AA Tel. 0151 632 5142 enquiries@cornerstoneprojects.co.uk www.cornerstoneprojects.co.uk VAT Reg. No. 851 4941 19

Company No. 5132353



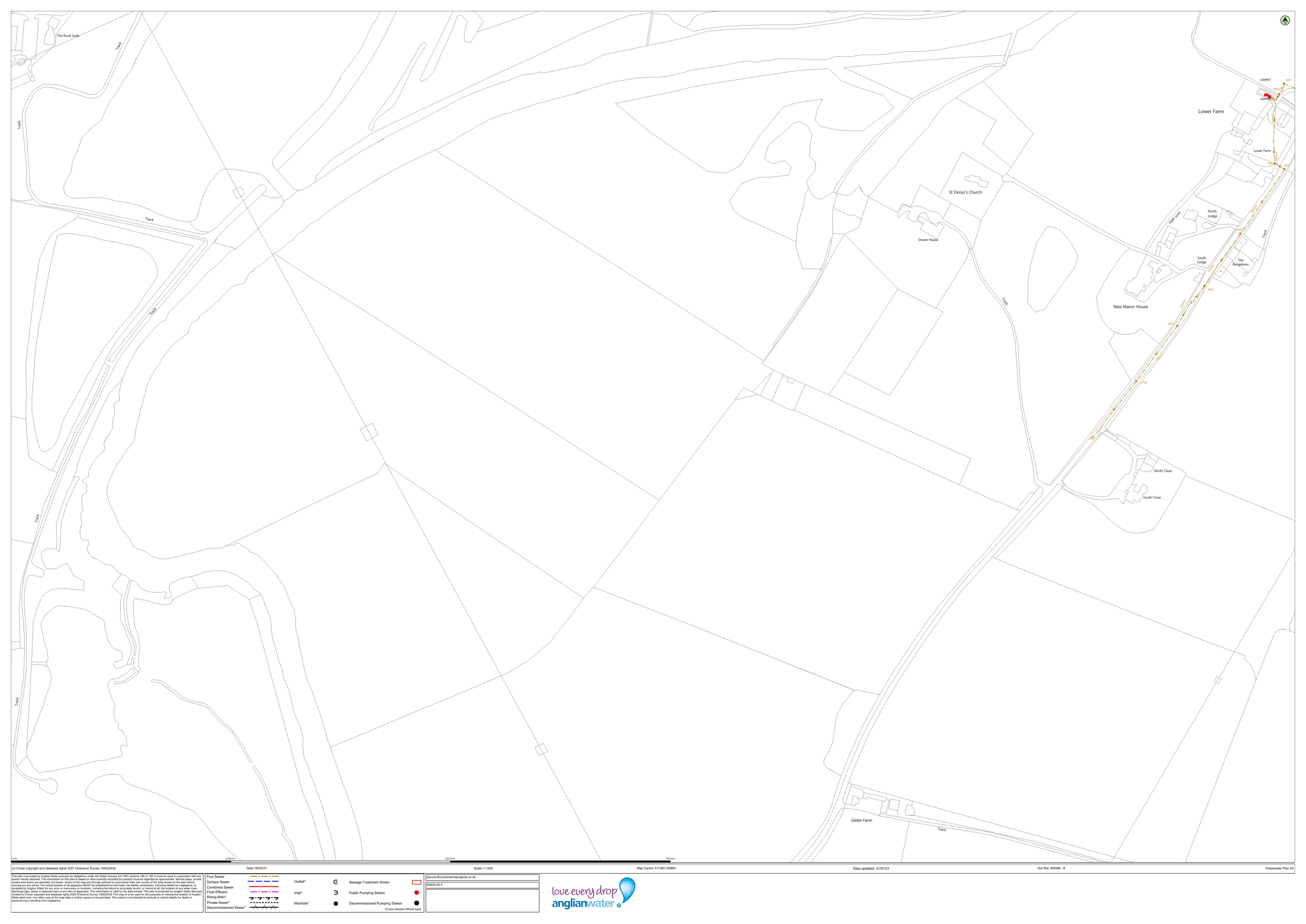
Manhole Reference Easting 0300 518095	Northing Liquid Type Cover Level Invert Level Depth to Invert 258329 F	Manhole ReferenceEastingNorthingLiquid TypeCover LevelInvert LevelDepth to Invert0251518064258289S	Manhole Reference Easting Northing Liquid Type Cover Level Invert Level Depth to Invert	Manhole Reference Easting Northing Liquid Type Cover Level Invert Level Depth to Invert	Manhole Reference Easting Northing Liquid Type Cover Level Invert Level Depth to Invert	Manhole Reference Easting Northing Liquid Type Cover Level Invert Level Depth to Invert
0301 518071 0500 518061 0501 518067	258325 F	0252 518072 258296 S - - - 0350 518073 258304 S - - - 0351 518070 258328 S - - -				
0502 518088 0503 518078 0504 518048	258573 F	0352 518092 258332 S - - - 1052 518193 258026 S - 15.209 - 1150 518105 258199 S - - -				
0505 518032 0506 518022 0507 518055	258529 F - - - 258527 F - - - 258516 F - - -	1151 518145 258183 S - - - 1152 518179 258189 S - - - 1153 518196 258192 S - - -				
1000 518172 1001 518148 1100 518198	258058 F	1250 518131 258264 S - - - 1251 518135 258245 S - - - 1252 518139 258219 S - - -				
1101 518181 1102 518143 1103 518103	258187 F - - - 258181 F - - - 258196 F - - -	1253 518142 258205 S - - - - 1254 518165 258270 S - - - - 1255 518181 258273 S - - - -				
1200 518139 1201 518137 1202 518132	258203 F - - - 258216 F - - - 258242 F - - -	1256 518191 258290 S - - - 1257 518192 258296 S - - - 1350 518119 258336 S - - -				
1203 518128 1204 518162 1205 518179	258265 F - - - 258271 F - - - 258274 F - - -	1351 518122 258315 S - - - 1352 518187 258331 S - - - 1353 518191 258344 S - - -				
1206 518189 1207 518191 1300 518185	258290 F	1354 518187 258368 S - - - 1355 518117 258348 S - - - 1356 518111 258381 S - - -				
1301 518158 1302 518190 1303 518185	258391 F	1357 518152 258354 S - - - 1358 518146 258387 S - - - 1359 518156 258389 S - - - 1300 540402 258384 S - - -				
1304 518120 1305 518116 1306 518114	258311 F	1360 518183 258394 S				
1308 518109 1400 518150 1401 518167	258378 F	1453 518166 258443 S				
1402 518192 1403 518129 1404 518134	258454 F	2052 518248 258058 S - 15.351 - 2053 518246 258079 S - 15.456 - 2450 518232 258402 S				
140551813314065181321407518136	258474 F	3051 518317 258067 S - 15.61 - 3052 518370 258074 S - 15.736 - 4051 518437 258087 S - 15.862 -				
140851813814095181401410518141	258467 F	4052 518473 258094 S - 15.945 - 4451 518488 258419 S - - - 4452 518490 258442 S - - -				
141151814315005181542001518252	258460 F - - - 258569 F - - - 258055 F - 14.956 -	4453 518480 258464 S - - - 4553 518492 258535 S 16.83 15.98 0.85 4554 518472 258534 S 16.88 16.22 0.66				
2002 518253 2003 518250 2004 518229	258040 F - 15.126 - 258077 F - 15.156 - 258066 F - - -	4555 518461 258528 S 16.92 16.42 0.5 5351 518537 258326 S - - - - 5352 518541 258352 S - - - -				
2100 518228 2400 518293 2401 518281	258195 F - - - 258465 F - - - 258459 F - - -	5353 518535 258335 S - - - - 5354 518520 258373 S - - - - 5355 518573 258357 S - - - -				
2402 518274 2403 518256 2404 518284	258452 F	5451 518536 258492 S - - - 5452 518539 258467 S 16.97 15.39 1.58 5453 518549 258444 S 16.94 15.43 1.51				
2405 518299 2406 518266 2407 518250	258429 F	5454 518542 258454 S 16.92 15.41 1.51 5455 518575 258420 S 17.11 15.54 1.57 5456 518586 258430 S 17.16 15.88 1.28 5457 518582 258465 S 17.43 16.21 1.22				
2502 518256 2503 518246 2504 518243	258575 F	5457 518502 258403 3 17.43 10.21 1.22 5458 518521 258446 S - - - 5550 518518 258571 S - - - 5551 518525 258546 S - - -				
3001 518376 3002 518322 3400 518383	258072 F - 14.076 - 258064 F - 14.476 - 258465 F	5552 518535 258520 S - - - 6251 518699 258300 S - - - 6252 518612 258297 S - - -				
3401 518359 3402 518344 3403 518329	258466 F	6351 518627 258366 S 17.43 15.74 1.69 6352 518600 258378 S 17.43 15.63 1.8 6353 518656 258368 S - 15.8 -				
3404 518320 3405 518359 3406 518397	258477 F - - - 258418 F - - - 258410 F - - -	6354 518698 258319 S - - - 6355 518659 258318 S - - - 6356 518645 258301 S - - -				
3407 518319 3502 518327 3503 518327	258426 F	6451 518673 258466 S 17.55 - - 6452 518602 258443 S - 15.93 - 6453 518628 258461 S 17.53 16 1.53				
3504 518324 3505 518368 4001 518486	258523 F	6454 518637 258426 S 17.51 16.36 1.15 6455 518647 258412 S 17.64 16.56 1.08 6553 518632 258540 S - - - 7351 518755 258370 S 18.03 16.15 1.88				
4002 518442 4003 518482 4004 518483 4005 518489	258084 F - 13.676 - 258018 F 9.33 6.824 2.506 258033 F 9.2 6.624 2.576 258034 F	7351 518755 258370 S 18.03 16.15 1.88 7352 518800 258364 S 18.56 16.42 2.14 7353 518722 258373 S 17.66 15.99 1.67 7354 518721 258380 S 17.65 16.18 1.47				
4400 518480 4401 518493 4402 518490	258466 F	7355 518719 258399 S 17.73 16.32 1.41 7356 518768 258364 S 18.19 16.18 2.01 7357 518790 258306 S 19 17.09 1.91				
450351849045045184674505518458	258537 F - 15.32 - 258535 F 16.89 15.52 1.37 258529 F 16.96 15.73 1.23	7358 518762 258307 S 18.54 16.9 1.64 7359 518760 258328 S 18.46 16.5 1.96 7451 518728 258425 S 17.88 16.54 1.34				
4900 518442 4901 518481 5300 518597	257981 F 9.19 7.724 1.466 257985 F 9.66 7.224 2.436 258378 F 17.38 15.11 2.27	7452 518756 258426 S 18.2 16.85 1.35 7453 518763 258443 S - - - 7552 518783 258570 S 18.2 17.315 0.885				
5301 518571 5302 518517 5303 518537	258359 F - - - 258374 F - - - 258354 F - - -	7554 518790 258530 S 18.75 17.31 1.44 7555 518700 258500 S - - - 8352 518872 258397 S 19.642 18.222 1.42				
5304 518533 5305 518535 5401 518534	258334 F	8353 518836 258378 S				
5402 518536 5403 518550 5404 518540	258469 F 17 14.61 2.39 258439 F 16.94 14.76 2.18 258455 F 16.94 14.67 2.27 258430 F 17.44 14.90 2.27	8453 518883 258416 S 19.947 18.577 1.37 8551 518812 258535 S 20.923 19.238 1.685 8552 518856 258546 S 22.664 20.729 1.935 8553 548005 258550 20.923 10.435 1.405				
5406 518582 5407 518582 5408 518519	258420 F 17.14 14.89 2.25 258431 F 17.13 15.13 2 258468 F 17.43 15.67 1.76 258447 F	8553 518885 258558 S 19.23 18.125 1.105 8554 518821 258517 S - - - 9451 518914 258489 S 21.979 19.909 2.07 9551 518905 258507 S 22.391 21.071 1.32				
5504 518522 5505 518531 5506 518587	258547 F 17.18 14.17 3.01 258521 F 17.27 14.27 3 258534 F 17.29 15.09 2.2	9552 518922 258519 S 23.583 22.263 1.32 9553 518930 258537 S 24.696 23.356 1.34				
620051869762015186106300518626	258299 F - - - 258299 F - - - 258364 F 17.4 15.27 2.13					
630151865463025186566303518695	258365 F 17.27 15.37 1.9 258316 F - - - 258317 F - - -					
6304 518645 6400 518684 6401 518630	258302 F					
6403 518647 6404 518601 6501 518611	258425 F 17.52 16.06 1.46 258415 F 17.64 16.24 1.4 258446 F 17.28 15.36 1.92 258534 F 17.36 15.31 2.05					
7300 518755 7301 518770 7302 518763	258367 F 18.02 15.75 2.27 258360 F 18.23 15.87 2.36 258326 F - 16.21 -					
7303 518764 7304 518789 7305 518717	258309 F 18.6 16.33 2.27 258308 F 18.94 16.64 2.3 258400 F 17.72 15.92 1.8					
7306 518720 7401 518706 7402 518762	258370 F 17.64 15.62 2.02 258496 F 18.33 16.15 2.18 258445 F 18.78 16.75 2.03					
7403 518793 7404 518753 7405 518726	258456 F 18.4 17 1.4 258429 F 18.18 16.41 1.77 258428 F 17.89 16.11 1.78					
7501 518787 7502 518798 7503 518733	258554 F 18.72 17.197 1.523 258555 F - - - 258549 F 18.318 15.428 2.89 258524 F 18.220 15.700 2.44					
7505 518740 8301 518870	258524 F 18.239 15.799 2.44 258511 F 18.167 15.877 2.29 258399 F 19.67 18.99 0.68 258362 F 18.63 16.13 2.5					
8303 518832 8401 518833 8402 51883	258362 F 18.63 16.13 2.5 258376 F 19.12 16.59 2.53 258472 F - 17.72 - 258457 F 19.828 18.388 1.44					
8403 518896 8404 518880 8405 518829	258478 F 20.901 19.111 1.79 258415 F					
8501 518801 8502 518840 8503 518882	258539 F 18.871 17.356 1.515 258545 F 20.263 18.348 1.915 258558 F 22.326 20.391 1.935					
8503 518882 9501 518903 0250 518020	258505 F					
						Our Ref: 492566 - 2



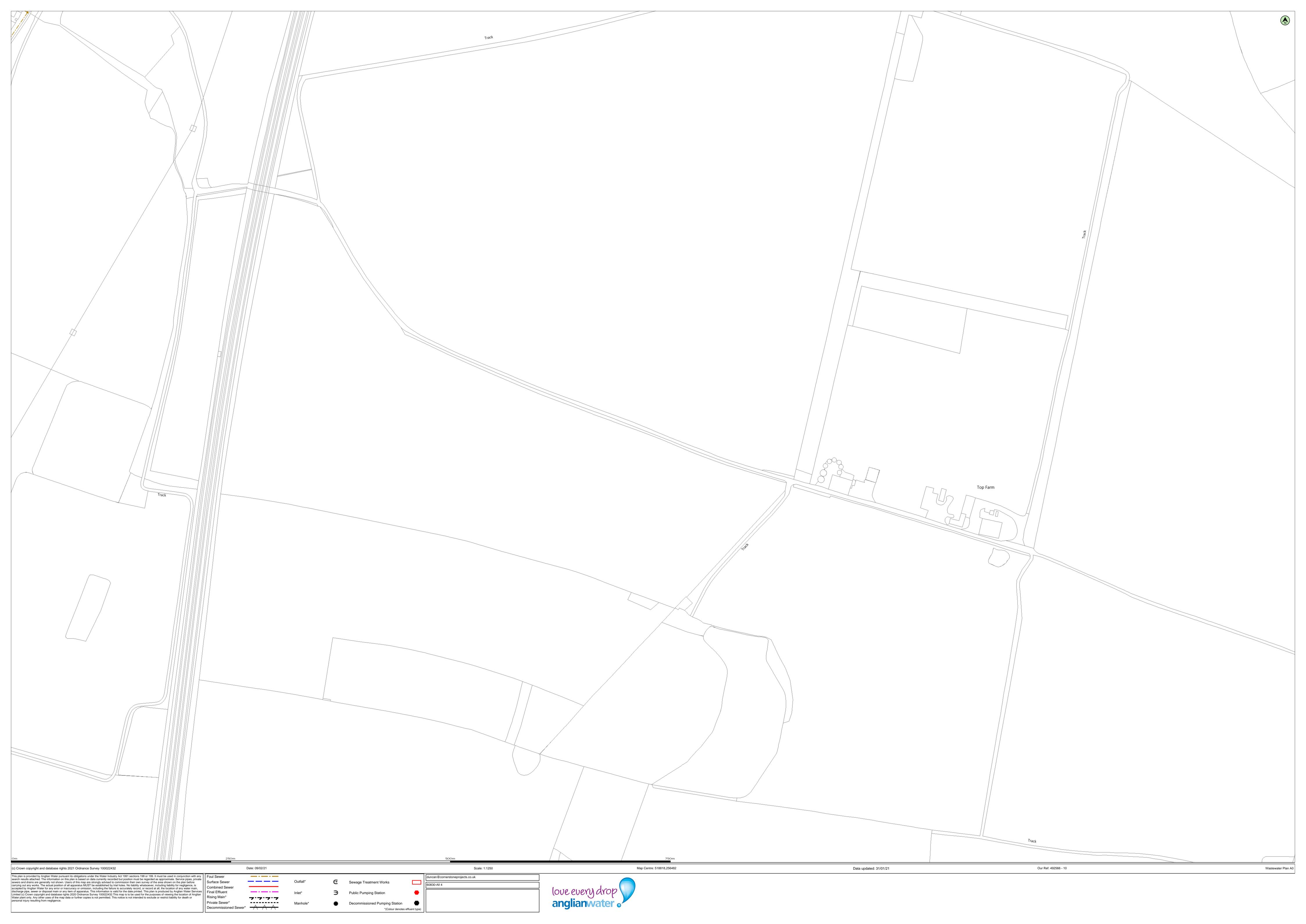
Manhole Refere	ence Easting 518096 518100	Northing 257044 257051	F -	Invert Level Depth to Invert	Manhole Reference Easting Northing Liquid Type Cover Level Invert Level Depth to Invert	Manhole Reference Easting Northing Liquid Type Cover Level Invert Level Depth to Invert	Manhole Reference Easting Northing Liquid Type Cover Level Invert Level Depth to Invert	Manhole Reference Easting Northing Liquid Type Cover Level Invert Level Depth to Invert	Manhole Reference Easting Northing Liquid Type Cover Level Invert Level Depth to Invert
0801 0802	518056 518015	256892 256832	F -						
0901 1001	518095 518105	256972 257062	F -						
1002	518144 518136	257048 257027	F -						
1101 1901	518168 518106	257112 256965	F -						
9701 9702	517984 517937	256787 256724	F -						
		1	,						Our Ref: 492566 - 4
									Cai Noi. 402000 4



Manhole Reference Easting Northing Liquid Type Cover Level Invert Lev	vel Depth to Invert Manhole Reference Easting	Northing Liquid Type Cover Level Invert Leve	Depth to Invert	nole Reference Easting Northing	Liquid Type Cover Level Invert Level	Depth to Invert	Manhole Reference Easting Northing	g Liquid Type Cover Level Inv	overt Level Depth to Invert
									Our Ref: 492566 - 6



Manhole ReferenceEastingNorthingLiquid TypeCover LevelInvert LevelDepth to Invert0001518096257044F	Manhole Reference Easting Northing Liquid Type Cover Level Invert Level Depth to Invert	Manhole Reference Easting Northing Liquid Type Cover Level Invert Level Depth to Invert	Manhole Reference Easting Northing Liquid Type Cover Level Invert Level Depth to Invert	Manhole Reference Easting Northing Liquid Type Cover Level Invert Level Depth to Invert	Manhole Reference Easting Northing Liquid Type Cover Level Invert Level Depth to Invert
0002 518100 257051 F					
0802 518015 256832 F					
1001 518105 257062 F					
1901 518106 256965 F - - - 8601 517888 256661 F - - -					
9701 517984 256787 F 9702 517937 256724 F					
					Our Ref: 492566 - 8



Manhole ReferenceEastingNorthingLiquid TypeCover LevelInvert LevelDepth to Invert1901518106256965F	Manhole Reference Easting Northing Liquid Type Cover Level Invert Level Depth to Invert	Manhole Reference Easting Northing Liquid Type Cover Level Invert Level Depth to Invert	Manhole Reference Easting Northing Liquid Type Cover Level Invert Level Depth to Invert	Manhole Reference Easting Northing Liquid Type Cover Level Invert Level Depth to Invert	Manhole Reference Easting Northing Liquid Type Cover Level Invert Level Depth to Invert
					Our Ref: 492566 -













map area

Ordnance Survey © Crown Copyright, 100018507

Ordnance Survey @ Crown Copyright, 100018507


Ordnance Survey @ Crown Copyright, 100018507

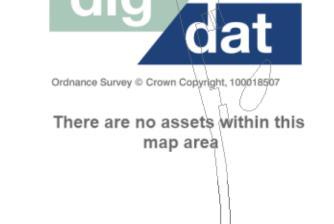
There are no assets within this

map area









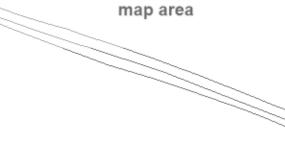








There are no assets within this










There are no assets within this

map area











Ordnance Survey © Crown Copyright, 100018507

Ordnance Survey © Crown Copyright, 199018507

Ordnance Survey © Crown Copyright, 100018507

There are no assets within this

map area

Ordnance Survey © Crown Copyright, 100018507

There are no assets within this

map area

Ordnance Survey © Crown Copyright, 109018507

Ordnance Survey © Crown Copyright, 100018507

There are no assets within this

map area

Ordnance Survey © Crown Copyright, 109018507

Ordnance Survey © Crown Copyright, 100018507

There are no assets within this

map area



map area

Ordnance Survey @ Grown Copyright, 100018507

Ordnance Survey © Crown Copyright, 100018507

There are no assets within this

map area

There are no assets within this

map area

There are no assets within this

map area

Ordnance Survey © Crown Copyright, 100018507

There are no assets within this

map area

.co.vK





map area



Ordnance Survey © Cr

There are no

Ordnance Survey © C

There are no



dot
\\ ual
Ordnance Survey © Crown Copyright, 100018507
Cidifalde Salvey & Cidim Copyright, 1000 1000
There are no assets within th



map area











There are no assets within this

map area

map area

Abbotsley Country Homes

10 2 1	4 1		
Ordnance Survey © Crown Copyright, 100018507	[] #]	'	Ordnance Survey © Grown Copyright, 100018507
		[=]	
There are no assets within this			There are no assets within the
map area			maparea
		\ ~~~	



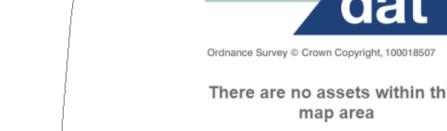


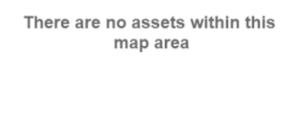

































// lo	.co.vk
	dat
Ordnance Survey © Crown	Copyright, 100018507

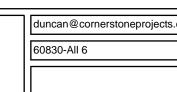
/	//	Ordnance	Survey	© Cr	own (Copyrig	ht, 1000185	07
	П	There	are	no	as	sets	within	thi
1				m	ар	area	l	

	map area	
. (


Rising Main*

Private Sewer*











Ordnance Survey © Crown Copyright, 100018507

There are no assets within this

map area





Manhole Reference Easting	Northing Liquid Type Cover Level	Invert Level Depth to Invert	Manhole Reference Easting	Northing Liquid Type Cover Level	Invert Level Depth to Invert	Manhole Reference Easting	Northing Liquid Type Cover Level Invert Level Depth to Invert	Manhole Reference	e Easting Northing	Liquid Type Cover Level Invert Level Depth to Invert
	,		l	,						Our Ref: 492566 - 12



map area



Ordnance Survey © Crown Copyright, 100018507 There are no assets within this

map area



There are no assets within this map area



There are no assets within this

map area

Ordnance Survey © Crown Copyright, 100018507

There are no assets within this



There are no assets within this

Ordnance Survey © Crown Copyright, 100018507

There are no assets within this

map area

Ordnance Survey © Crown Copyright, 100018507

There are no assets within this

map area

Ordnance Survey © Crown Copyright, 100018507 There are no assets within this map area



There are no assets within this

map area



There are no assets within this map area



There are no assets within this

map area



Ordnance Survey © Crown Copyright, 100018507

There are no assets within this



There are no assets within this map area



There are no assets within this

map area



There are no assets within this map area



There are no assets within this map area



There are no assets within this map area

Ordnance Survey © Crown Copyright, 100018507



Ordnance Survey © Crown Copyright, 100018507 There are no assets within this map area



There are no assets within this map area



There are no assets within this map area



There are no assets within this

Ordnance Survey © Crown Copyright, 100018507 There are no assets within this map area



There are no assets within this map area



There are no assets within this map area



There are no assets within this

map area

Ordnance Survey © Crown Copyright, 100018507

There are no assets within this map area



map area

There are no assets within this



There are no assets within this map area



There are no assets within this map area



There are no assets within this map area



There are no assets within this map area



There are no assets within this map area



There are no assets within this map area



There are no assets within this map area



There are no assets within this map area



There are no assets within this map area



There are no assets within this map area

Ordnance Survey © Crown Copyright, 100018507

There are no assets within this

map area



There are no assets within this

map area

Ordnance Survey © Crown Copyright, 100018507

map area

There are no assets within this There are no assets within this

Ordnance Survey © Crown Copyright, 100018507

Ordnance Survey © Crown Copyright, 100018507 There are no assets within this

Ordnance Survey © Crown Copyright, 100018507 There are no assets within this

map area

Ordnance Survey © Crown Copyright, 100018507

There are no assets within this

map area

Ordnance Survey © Crown Copyright, 100018507

There are no assets within this

map area

Ordnance Survey © Crown Copyright, 100018507 There are no assets within this map area



Ordnance Survey © Crown Copyright, 100018507 There are no assets within this Ordnance Survey © Crown Copyright, 100018507 There are no assets within this map area

Ordnance Survey © Crown Copyright, 100018507

There are no assets within this

map area



map area

Ordnance Survey © Crown Copyright, 100018507 There are no assets within this map area

map area

Ordnance Survey © Crown Copyright, 100018507 There are no assets within this map area

Ordnance Survey © Crown Copyright, 100018507 There are no assets within this map area

Ordnance Survey © Crown Copyright, 100018507

Ordnance Survey © Crown Copyright, 100018507 There are no assets within this There are no assets within this map area

Ordnance Survey © Crown Copyright, 100018507 There are no assets within this

map area map area

Ordnance Survey © Crown Copyright, 100018507 There are no assets within this map area

Ordnance Survey © Crown Copyright, 1000 18507 There are no assets within this map area

Ordnance Survey © Crown Copyright, 100018507 There are no assets within this map area

Ordnance Survey © Crown Copyright, 100018507

There are no assets within this map area

Ordnance Survey © Crown Copyright, 100018507 There are no assets within this map area

Ordnance Survey © Crown Copyright, 100018507

There are no assets within this

map area

map area

Ordnance Survey © Crown Copyright, 100018507 There are no assets within this map area

Ordnance Survey © Crown Copyright, 100018507 There are no assets within this map area

Ordnance Survey © Crown Copyright, 100018507

There are no assets within this

map area

Ordnance Survey © Crown Copyright, 100018507 There are no assets within this map area

Ordnance Survey © Crown Copyright, 100018507 There are no assets within this map area

Ordnance Survey © Crown Copyright, 100018507 There are no assets within this

Ordnance Survey @ Crown Copyright, 100018507

There are no assets within this

map area

Ordnance Survey © Crown Copyright, 100018507

There are no assets within this

map area

There are no assets within this

Ordnance Survey © Crown Copyright, 100018507 There are no assets within this map area

Ordnance Survey © Crown Copyright, 100018507

There are no assets within this

This plan is provided by Anglian Water pursuant its obligations under the Water Industry Act 1991 sections 198 or 199. It must be used in conjunction with any search results attached. The information on this plan is based on data currently recorded but position must be regarded as approximate. Service pipes, private

(c) Crown copyright and database rights 2021 Ordnance Survey 100022432

personal injury resulting from negligence.

Ordnance Survey © Crown Copyright, 100018507

There are no assets within this

Ordnance Survey © Crown Copyright, 100018507

There are no assets within this

map area

Ordnance Survey © Crown Copyright, 100018507 There are no assets within this

Ordnance Survey © Crown Copyright, 100018507 There are no assets within this Scale: 1:1250

Ordnance Survey © Crown Copyright, 100018507 There are no assets within this Map Centre: 517575,255815 Ordnance Survey @ Crown Copyright, 100018507 There are no assets within this Ordnance Survey © Crown Copyright, 100018597

Ordnance Survey & Crown Copyright, 100018507

Combined Sewer accepted by Anglian Water for any error or inaccuracy or omission, including the failure to accurately record, or record at all, the location of any water main, discharge pipe, sewer or disposal main or any item of apparatus. This information is valid for the date printed. This plan is produced by Anglian Water Services Limited (c) Crown copyright and database rights 2020 Ordnance Survey 100022432. This map is to be used for the purposes of viewing the location of Anglian Water plant only. Any other uses of the map data or further copies is not permitted. This notice is not intended to exclude or restrict liability for death or

sewers and drains are generally not shown. Users of this map are strongly advised to commission their own survey of the area shown on the plan before carrying out any works. The actual position of all apparatus MUST be established by trial holes. No liability whatsoever, including liability for negligence, is Surface Sewer Private Sewer*

____ **J.J.J.**J -----

Date: 09/02/21

Sewage Treatment Works Public Pumping Station Decommissioned Pumping Station

*(Colour denotes effluent type

duncan@cornerstoneprojects.co.uk

Data updated: 31/01/21

Our Ref: 492566 - 14

There are no assets within this Wastewater Plan A0

Manhole Reference Easting Northing	Liquid Type Cover Level Invert Level Depth to Invert	Manhole Reference Easting Northing Liquid Type Cover Level Invert Level Depth to Invert	Manhole Reference Easting Northing Liquid Type Cover Level Invert Level Depth to Invert	Manhole Reference Easting Northing Liquid Type Cover Level Invert Level Depth to Invert	Manhole Reference Easting Northing Liquid Type Cover Level Invert Level Depth to Invert	Manhole Reference Easting Northing Liquid Type Cover Level Invert Level	Depth to Invert
							Our Ref: 492566 -

map area

map area

There are no assets within this

map area

Ordnance Survey © Crown Copyright, 100018507

map area

There are no assets within this

Ordnance Survey © Crown Copyright, 100018507

Ordnance Survey © Crown Copyright, 100018507

There are no assets within this

Ordnance Survey © Crown Copyright, 100018507

There are no assets within this

map area

Ordnance Survey © Crown Copyright, 100018507 There are no assets within this

Ordnance Survey © Crown Copyright, 100018507 There are no assets within this

map area



Ordnance Survey © Crown Copyright, 100018507 There are no assets within this

map area

Ordnance Survey © Crown Copyright, 100018507

There are no assets within this map area

Ordnance Survey © Crown Copyright, 1,00018507

map area

There are no assets within this

Ordnance Survey © Crown Copyright, 100018507

map area

There are no assets within this

Ordnance Survey © Crown Copyright, 100018507

There are no assets within this

map area

There are no assets within this map area

Ordnance Survey © Crown Copyright, 100018507

There are no assets within this map area

There are no assets within this map area

Ordnance Survey © Crown Copyright, 100018507

Ordnance Survey © Crown Copyright, 100018507

map area

There are no assets within this map area



There are no assets within this map area



Ordnance Survey © Crown Copyright, 100018507 There are no assets within this map area

Ordnance Survey © Crown Copyright, 100018507

There are no assets within this

map area

Ordnance Survey @ Crown Copyright, 100018507 There are no assets within this map area

Ordnance Survey @ Crown Copyright, 100018507

There are no assets within this

map area

Ordnance Survey © Crown Copyright, 100018507 There are no assets within this

map area

Ordnance Survey © Crown Copyright, 100018507

Ordnance Survey © Crown Copyright, 100018507

There are no assets within this map area

Ordnance Survey © Crown Copyright, 100018507

There are no assets within this map area



There are no assets within this map area

Ordnance Survey © Crown Copyright, 100018507

There are no assets within this map area

Ordnance Survey © Crown Copyright, 100018507

There are no assets within this map area

Ordnance Survey © Crown Copyright, 100018507

There are no assets within this map area

There are no assets within this

map area

Ordnance Survey © Crown Copyright, 100018507

Ordnance Survey © Crown Copyright, 100018507

There are no assets within this

map area

There are no assets within this

map area

Ordnance Survey @ Crown Copyright, 100018507

There are no assets within this map area

Ordnance Survey © Crown Copyright, 100018507

Ordnance Survey © Crown Copyright, 100018507

There are no assets within this

map area

There are no assets within this map area

Ordnance Survey © Crown Copyright, 100018507

There are no assets within this map area



There are no assets within this map area

Ordnance Survey © Crown Copyright, 100018507

Ordnance Survey © Crown Copyright, 100018507

Ordnance Survey © Crown Copyright, 100018507

There are no assets within this

map area

There are no assets within this

map area

There are no assets within this

map area

There are no assets within this map area

Ordnance Survey @ Crown Copyright, 100018507

There are no assets within this

map area

Ordnance Survey © Crown Copyright, 100018507

Ordnance Survey © Crown Copyright, 100018507

There are no assets within this

map area

map area

There are no assets within this

map area

Ordnance Survey @ Crown Copyright, 100018507

There are no assets within this

map area

Ordnance Survey © Crown Copyright, 100018507

There are no assets within this

map area

Ordnance Survey © Crown Copyright, 100018507

Ordnance Survey © Crown Copyright, 100018507

There are no assets within this

map area

There are no assets within this map area

Ordnance Survey © Crown Copyright, 100018507 There are no assets within this

map area

Ordnance Survey © Crown Copyright, 100018507

Ordnance Survey © Crown Copyright, 100018507

There are no assets within this

map area

There are no assets within this

map area

Ordnance Survey © Crown Copyright, 100018507 There are no assets within this

map area

Ordnance Survey © Crown Copyright, 100018507

Ordnance Survey © Crown Copyright, 100018507

There are no assets within this

map area

There are no assets within this

map area

Ordnance Survey © Crown Copyright, 100018507

There are no assets within this

map area

Ordnance Survey © Crown Copyright, 100018507

Ordnance Survey © Crown Copyright, 100018507

Ordnance Survey © Crown Copyright, 100018507

There are no assets within this

map area

There are no assets within this

map area

There are no assets within this

map area

Ordnance Survey © Crown Copyright, 100018507 There are no assets within this map area

Ordnance Survey © Crown Copyright, 100018507 There are no assets within this

map area

Ordnance Survey © Crown Copyright, 100018507

There are no assets within this

map area

Ordnance Survey © Crown Copyright, 100018507

Ordnance Survey © Crown Copyright, 100018507

There are no assets within this

Ordnance Survey © Crown Copyright, 100018507 There are no assets within this

map area

Ordnance Survey © Crown Copyright, 100018507

There are no assets within this

map area

Ordnance Survey © Crown Copyright, 100018507 There are no assets within this

map area

Ordnance Survey © Crown Copyright, 100018507

There are no assets within this

map area

Ordnance Survey © Crown Copyright, 100018507

There are no assets within this map area

Ordnance Survey © Crown Copyright, 100018507

Ordnance Survey @ Crown Copyright, 100018507 map area

There are no assets within this

There are no assets within this

Ordnance Survey @ Crown Copyright, 100018507

Ordnance Survey © Crown Copyright, 100018507 map area

Ordnance Survey © Crown Copyright, 100018507

There are no assets within this

(c) Crown copyright and database rights 2021 Ordnance Survey 100022432

Ordnance Survey © Crown Copyright, 100018507

There are no assets within this

Ordnance Survey © Crown Copyright, 100018507 There are no assets within this

Sewage Treatment Works

duncan@cornerstoneprojects.co.uk 60830-All 8

Ordnance Survey © Crown Copyright, 100018507 There are no assets within this Scale: 1:1250



Map Centre: 518986,255611

There are no assets within this

Data updated: 31/01/21

Ordnance Survey © Crown Copyright, 100018507

There are no assets within this Our Ref: 492566 - 16

Ordnance Survey © Crown Copyright, 100018507

This plan is provided by Anglian Water pursuant its obligations under the Water Industry Act 1991 sections 198 or 199. It must be used in conjunction with any search results attached. The information on this plan is based on data currently recorded but position must be regarded as approximate. Service pipes, private sewers and drains are generally not shown. Users of this map are strongly advised to commission their own survey of the area shown on the plan before carrying out any works. The actual position of all apparatus MUST be established by trial holes. No liability whatsoever, including liability for negligence, is accepted by Anglian Water for any error or inaccuracy or omission, including the failure to accurately record, or record at all, the location of any water main, discharge pipe, sewer or disposal main or any item of apparatus. This information is valid for the date printed. This plan is produced by Anglian Water Services Limited (c) Crown copyright and database rights 2020 Ordnance Survey 100022432. This map is to be used for the purposes of viewing the location of Anglian Water plant only. Any other uses of the map data or further copies is not permitted. This notice is not intended to exclude or restrict liability for death or personal injury resulting from negligence.

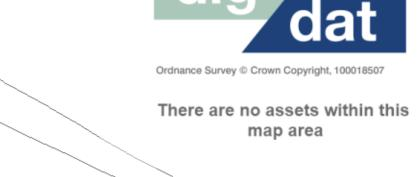
Surface Sewer Combined Sewer Private Sewer*

Date: 09/02/21

____ **J.J.J.**J -----

Public Pumping Station Decommissioned Pumping Station *(Colour denotes effluent type











There are no assets within this map area




There are no assets within this




There are no assets within this

Wastewater Plan A0

Manhole Reference Easting Northing Liquid Type Cover Level Invert Level Depth to Invert	Manhole Reference Easting Northing Liquid Type Cover Level Invert Level Depth to Invert	Manhole Reference Easting Northing Liquid Type Cover Level Invert Level Depth to Invert	Manhole Reference Easting Northing Liquid Type Cover Level Invert Level Depth to Invert	Manhole Reference Easting Northing Liquid Type Cover Level Invert Level Depth to Invert	Manhole Reference Easting Northing Liquid Type Cover Level Invert Level Depth to Invert
					Our Ref: 492566 -









map area



There are no assets within this

map area





There are no assets within this

map area



Ordnance Survey © Cr

There are no

Ordnance Survey ®-Cr

There are no

Ordnance Survey © Cr

There are no

Ordnance Survey © Cr

There are no

Ordnance Survey © Cr

There are no

Ordnance Survey © C

There are no

Highfield House



Ordnance Survey © Crown Copyright, 100018507 There are no assets within this

map area

map area

map area

There are no assets within this

map area

Ordnance Survey © Crown Copyright, 100018507 Ordnance Survey @ Crown Copyright, 100018507 There are no assets within this There are no assets within this

Ordnance Survey © Crown Copyright, 100018507 There are no assets within this

map area

Ordnance Survey © Crown Copyright, 100018507

There are no assets within this map area

map area

Ordnance Survey © Crown Copyright, 100018507 Ordnance Survey © Crown Copyright, 100018507 There are no assets within this There are no assets within this

map area

Ordnance Survey © Crown Copyright, 100018507 There are no assets within this Ordnance Survey © Crown Copyright, 100018507

map area

There are no assets within this map area

Ordnance Survey © Crown Copyright, 100018507 There are no assets within this map area

Ordnance Survey © Crown Copyright, 100018507 There are no assets within this map area

Ordnance Survey @ Crown Copyright, 100018507 Ordnance Survey © Crown Copyright, 100018507 There are no assets within this There are no assets within this map area map area

Ordnance Survey © Crown Copyright, 100018507 There are no assets within this map area

There are no assets within this

map area

Ordnance Survey © Crown Copyright, 100018507

Ordnance Survey © Crown Copyright, 100018507 There are no assets within this

map area

There are no assets within this map area

Ordnance Survey @ Crown Copyright, 100018507

Ordnance Survey @ Crown Copyright, 100018507

There are no assets within this map area

Ordnance Survey © Crown Copyright, 100018507

There are no assets within this map area

There are no assets within this map area

Ordnance Survey @ Crown Copyright, 100018507

There are no assets within this

map area

Ordnance Survey © Crown Copyright, 100018507

There are no assets within this map area

Ordnance Survey © Crown Copyright, 100018507

Ordnance Survey @ Crown Copyright, 100018507

There are no assets within this map area

Ordnance Survey © Crown Copyright, 100018507

Ordnance Survey © Crown Copyright, 100018507 There are no assets within this map area

There are no assets within this map area

Ordnance Survey © Crown Copyright, 100018507

There are no assets within this map area

There are no assets within this map area

Ordnance Survey © Crown Copyright, 100018507

There are no assets within this map area

Ordnance Survey © Crown Copyright, 100018507

Ordnance Survey @ Crown Copyright, 100018507

There are no assets within this map area

There are no assets within this map area

Ordnance Survey © Crown Copyright, 100018507

Ordnance Survey © Crown Copyright, 100018507

There are no assets within this

map area

There are no assets within this map area

Ordnance Survey © Crown Copyright, 100018507

There are no assets within this map area

Ordnance Survey © Crown Copyright, 100018507

There are no assets within this map area

Ordnance Survey © Crown Copyright, 100018507

There are no assets within this map area

Ordnance Survey © Crown Copyright, 100018507

There are no assets within this map area Highfield Farm

Ordnance Survey © Crown Copyright, 100018507 There are no assets within this map area

Ordnance Survey © Crown Copyright, 100018507

Ordnance Survey © Crown Copyright, 100018507

There are no assets within this map area

Ordnance Survey © Crown Copyright, 100018507 There are no assets within this map area

Ordnance Survey © Crown Copyright, 100018507

There are no assets within this map area

Ordnance Survey @ Crown Copyright, 100018507

There are no assets within this map area

Ordnance Survey @ Crown Copyright, 100018507 There are no assets within this map area

Ordnance Survey @ Crown Copyright, 100018507

There are no assets within this map area

Ordnance Survey @ Crown Copyright, 100018507

There are no assets within this map area

Ordnance Survey © Crown Copyright, 100018507

There are no assets within this map area

Ordnance Survey © Crown Copyright, 100018507

There are no assets within this

map area

Ordnance Survey @ Crown Copyright, 100018507 There are no assets within this map area

Ordnance Survey @ Crown Copyright, 100018507 There are no assets within this map area

Ordnance Survey @ Crown Copyright, 100018507 map area

There are no assets within this

Ordnance Survey © Crown Copyright, 100018507 There are no assets within this map area

Ordnance Survey © Crown Copyright, 100018507

There are no assets within this

map area

Ordnance Survey © Crown Copyright, 100018507

There are no assets within this map area

Ordnance Survey © Crown Copyright, 100018507

There are no assets within this map area

Ordnance Survey © Crown Copyright, 100018507 There are no assets within this map area

Ordnance Survey @ Crown Copyright, 100018507

There are no assets within this

map area

Ordnance Survey @ Crown Copyright, 100018507

There are no assets within this

map area

Ordnance Survey @ Crown Copyright, 100018507 There are no assets within this

map area

Ordnance Survey © Crown Copyright, 100018507 There are no assets within this map area

Ordnance Survey © Crown Copyright, 100018507 There are no assets within this

map area

Ordnance Survey © Crown Copyright, 100018507 There are no assets within this map area

There are no assets within this map area

Ordnance Survey © Crown Copyright, 100018507

There are no assets within this map area

Ordnance Survey © Crown Copyright, 100018507

Ordnance Survey © Crown Copyright, 100018507

Ordnance Survey © Crown Copyright, 100018507

There are no assets within this

map area

There are no assets within this map area

Farm

Stone Hill

Crown copyright and database rights 2021 Ordnance Survey 100019209

Sewage Treatment Works 60830-All 9

Ordnance Survey © Crown Copyright, 100018507

There are no assets within this

map area

Our Ref: 492566 - 18

Data updated: 31/01/21 Foul Sewer Surface Sewer Combined Sewer Final Effluent Sewer Rising Main*

Private Sewer*

Decommissioned Sewer'

Public Pumping Station

Decommissioned Pumping Station

duncan@cornerstoneprojects.co.uk

This plan is provided by Anglian Water pursuant its plan is provided by Anglian Water pursuant its obligations under the Water Industry Act 1991 sections 198 or 199. It must be used in drains are generally not shown. Users of this map are strongly advised to commission their own survey of the area shown on the plan before carrying out any works. The actual position of all apparatus MUST be established by trial holes. No liability whatsoever, including liability for negligence, is accepted by Anglian Water Service pipes, private sewer on disposal main or any item of the pursoes of the map data or further copies is not permitted. This notice is not intended to exclude or restrict liability for death or personal injury resulting from negligence.

Map Centre: 520173.255481

anglianwater

Manhole Reference Easting	Northing Liquid Type Cover Level	Invert Level Depth to Invert	M	Manhole Reference Easting	Northing Liquid Type Cover Level	Invert Level Depth to Invert	Manhole Reference Easting	Northing Liquid Type Cover Level Invert Level Depth to Invert	Easting Northing	Liquid Type Cover Level Invert Level Depth to Invert
										Our Ref: 492566 -
										Our Ref: 492566 - 18

map area

Ordnance Survey © Crown Copyright, 100018507

map area

There are no assets within this

map area

Ordnance Survey © Crown Copyright, 100018507

There are no assets within this

map area

Ordnance Survey © Crown Copyright, 100018507 There are no assets within this

map area

Ordnance Survey © Crown Copyright, 100018507

There are no assets within this

map area

Ordnance Survey © Crown Copyright, 100018507

There are no assets within this

Ordnance Survey © Crown Copyright, 100018507

There are no assets within this

map area

Ordnance Survey © Crown Copyright, 100018507

There are no assets within this

map area

Ordnance Survey © Crown Copyright, 100018507

There are no assets within this

map area

Ordnance Survey © Crown Copyright, 100018507

There are no assets within this map area

Ordnance Survey © Crown Copyright, 100018507 There are no assets within this

There are no assets within this map area

Ordnance Survey © Crown Copyright, 100018507 There are no assets within this

map area

Ordnance Survey © Crown Copyright, 100018507 There are no assets within this map area

Ordnance Survey © Crown Copyright, 100018507

There are no assets within this

map area

Ordnance Survey © Crown Copyright, 100018507

There are no assets within this

map area

Ordnance Survey © Crown Copyright, 100018507

There are no assets within this

Ordnance Survey © Crown Copyright, 100018507 There are no assets within this map area

Ordnance Survey © Crown Copyright, 100018507

There are no assets within this

map area

Ordnance Survey © Crown Copyright, 100018507

Ordnance Survey © Crown Copyright, 100018507

There are no assets within this

map area

There are no assets within this map area

Ordnance Survey © Crown Copyright, 100018507

Ordnance Survey © Crown Copyright, 100018507

There are no assets within this

map area

There are no assets within this map area

Ordnance Survey © Crown Copyright, 100018507

There are no assets within this

map area

Ordnance Survey © Crown Copyright, 100018507 There are no assets within this map area

Ordnance Survey © Crown Copyright, 100018507

There are no assets within this

map area

Ordnance Survey © Crown Copyright, 100018507 There are no assets within this Ordnance/Survey © Crown Copyright, 100018507

There are no assets within this map area

Ordnance Survey © Crown Copyright, 100018507

There are no assets within this map area

Ordnance Survey © Crown Copyright, 100018507

There are no assets within this map area

Ordnance Survey © Crown Copyright, 100018507

There are no assets within this map area

Ordnance Survey © Crown Copyright, 100018507

There are no assets within this map area

Ordnance Survey © Crown Copyright, 100018507 Silos

There are no assets within this map area

Ordnance Survey © Crown Copyright, 100018507

There are no assets within this map area

Ordnance Survey © Crown Copyright, 100018507

There are no assets within this map area

map area

Ordnance Survey © Crown Copyright, 100018507 There are no assets within this Ordnance Survey © Crown Copyright, 100018507

There are no assets within this map area

Ordnance Survey © Crown Copyright, 100018507

There are no assets within this

map area

Ordnance Survey © Crown Copyright, 100018507

map area

There are no assets within this

Ordnance Survey © Crown Copyright, 100018507

map area

There are no assets within this

Ordnance Survey © Crown Copyright, 100018507

There are no assets within this map area

Ordnance Survey © Crown Copyright, 100018507 There are no assets within this map area

Ordnance Survey © Crown Copyright, 100018507 There are no assets within this map area

Ordnance Survey © Crown Copyright, 100018507

There are no assets within this

map area

Ordnance Survey © Crown Copyright, 100018507 There are no assets within this

map area

Ordnance Survey © Crown Copyright, 100018507

There are no assets within this

map area

Ordnance Survey Crown Copyright, 100018507 There are no assets within this map area

Ordnance Survey © Crown Copyright, 100018507 There are no assets within this map area

Ordnance Survey © Crown Copyright, 100018507

There are no assets within this

map area

Ordnance Survey © Crown Copyright, 100018507 There are no assets within this map area

Ordnance Survey © Crown Copyright, 100018507

There are no assets within this

map area

There are no assets within this map area

Ordnance Survey © Crown Copyright, 100018507

Ordnance Survey © Crown Copyright, 100018507

Ordnance Survey © Crown Copyright, 100018507

There are no assets within this

map area

There are no assets within this map area

Ordnance Survey © Crown Copyright, 100018507

There are no assets within this

map area

Ordnance Survey © Crown Copyright, 100018507

There are no assets within this

Ordnance Survey © Crown Copyright, 100018507

Ordnance Survey © Crown Copyright, 100018507

There are no assets within this

map area

There are no assets within this map area

Ordnance Survey © Crown Copyright, 100018507

There are no assets within this

map area

Ordnance Survey © Crown Copyright, 100018507

There are no assets within this

map area

Ordnance Survey © Crown Copyright, 100018507 There are no assets within this map area

Ordnance Survey © Crown Copyright/100018507

There are no assets within this

map area

Ordnance Survey © Crown Copyright, 100018507 There are no assets within this map area

Ordnance Survey © Crown Copyright, 100018507

Ordnance Survey © Crown Copyright, 100018507

There are no assets within this

map area

There are no assets within this map area

There are no assets within this

There are no assets within this

Ordnance Survey © Crown Copyright, 100018507

Ordnance Survey © Crown Copyright, 100018507

There are no assets within this

map area

Ordnance Survey © Crown Copyright, 100018507

There are no assets within this

map area

Ordnance Survey © Crown Copyright, 100018507 There are no assets within this Ordnance Survey © Crown Copyright, 100018507 There are no assets within this

map area

Ordnance Survey © Crown Copyright, 100018507

Ordnance Survey © Crown Copyright, 100018507

Ordnance Survey © Crown Copyright, 100018507

There are no assets within this

Map Centre: 517295,255102

Ordnance Survey © Crown Copyright, 100018507 There are no assets within this map area

There are no assets within this map area

There are no assets within this

Ordnance Survey © Crown Copyright, 100018507

There are no assets within this

Data updated: 31/01/21

(c) Crown copyright and database rights 2021 Ordnance Survey 100022432 This plan is provided by Anglian Water pursuant its obligations under the Water Industry Act 1991 sections 198 or 199. It must be used in conjunction with any search results attached. The information on this plan is based on data currently recorded but position must be regarded as approximate. Service pipes, private sewers and drains are generally not shown. Users of this map are strongly advised to commission their own survey of the area shown on the plan before carrying out any works. The actual position of all apparatus MUST be established by trial holes. No liability whatsoever, including liability for negligence, is accepted by Anglian Water for any error or inaccuracy or omission, including the failure to accurately record, or record at all, the location of any water main, discharge pipe, sewer or disposal main or any item of apparatus. This information is valid for the date printed. This plan is produced by Anglian Water Services Limited (c) Crown copyright and database rights 2020 Ordnance Survey 100022432. This map is to be used for the purposes of viewing the location of Anglian Water plant only. Any other uses of the map data or further copies is not permitted. This notice is not intended to exclude or restrict liability for death or personal injury resulting from negligence.

Gas Distribution

Surface Sewer Combined Sewer Private Sewer*

_____ ____ **J.J.J.**J -----

Date: 09/02/21

Sewage Treatment Works Public Pumping Station Decommissioned Pumping Station *(Colour denotes effluent type

duncan@cornerstoneprojects.co.uk

There are no assets within this Scale: 1:1250





man area

Ordnance Survey © Crown Copyright, 100018507

There are no assets within this Our Ref: 492566 - 20

Ordnance Survey © Crown Copyright, 100018507

Ordnance Survey © Crown Copyright, 100018507

There are no assets within this

map area

There are no assets within this

Wastewater Plan A0

Manhole Reference Easting Northing Liquid Type Cover Level Invert Level Depth to Invert	Manhole Reference Easting Northing Liquid Type Cover Level Invert Level Depth to Invert	Manhole Reference Easting Northing Liquid Type Cover Level Invert Level Depth to Invert	Manhole Reference Easting Northing Liquid Type Cover Level Invert Level Depth to Invert	Manhole Reference Easting Northing Liquid Type Cover Level Invert Level Depth to Invert	Manhole Reference Easting Northing Liquid Type Cover Level Invert Level Depth to Invert
					Our Ref: 492566 -

map area

map area

There are no assets within this

Ordnance Survey © Crown Copyright, 100018507

There are no assets within this

map area

Ordnance Survey © Crown Copyright, 100018507

There are no assets within this

map area

Ordnance Survey © Crown Copyright, 100018507

There are no assets within this

map area

Ordnance Survey © Crown Copyright, 100018507

There are no assets within this

map area

Ordnance Survey © Crown Copyright, 100018507

map area

Ordnance Survey © Crown Copyright, 100018507 There are no assets within this There are no assets within this

Ordnance Survey © Crown Copyright, 100018507 There are no assets within this

Ordnance Survey © Crown Copyright, 100018507

There are no assets within this map area

Ordnance Survey © Crown Copyright, 1000 18507

There are no assets within this map area

Ordnance Survey © Crown Copyright, 100018507

There are no assets within this

Ordnance Survey @ Crown Copyright, 100018507

There are no assets within this map area

Ordnance Survey © Crown Copyright, 100018507

There are no assets within this

map area

Ordnance Survey © Crown Copyright, 100018507

There are no assets within this map area

Ordnance Survey @ Crown Copyright, 100018507

There are no assets within this

map area

Ordnance Survey © Crown Copyright, 100018507

There are no assets within this map area

Ordnance Survey © Crown Copyright, 100018507

There are no assets within this

map area

Ordnance Survey © Crown Copyright, 100018507

There are no assets within this map area

Ordnance Survey © Crown Copyright, 100018507

There are no assets within this

map area

Ordnance Survey © Crown Copyright, 100018507

There are no assets within this map area

Ordnance Survey © Crown Copyright, 100018507

There are no assets within this

map area

Ordnance Survey © Crown Copyright, 100018507

Ordnance Survey @ Grown Copyright, 100018507

Ordnance Survey © Crown Copyright, 100018507

There are no assets within this

map area

There are no assets within this

map area

map area

There are no assets within this map area

Ordnance Survey © Crown Copyright, 100018507

There are no assets within this map area

Ordnance Survey © Crown Copyright, 100018507 There are no assets within this map area

There are no assets within this map area

Ordnance Survey © Crown Copyright, 100018507 There are no assets within this map area

Ordnance Survey Crown Copyright, 100018507

There are no assets within this map area

Ordnance Survey © Crown Copyright, 100018507 There are no assets within this map area

Ordnance Survey © Crown Copyright, 100018507 There are no assets within this

Ordnance Survey © Crown Copyright, 100018507

(c) Crown copyright and database rights 2021 Ordnance Survey 100022432

There are no assets within this

Ordnance Survey © Crown Copyright, 100018507

Ordnance Survey © Crown Copyright, 100018507

Scale: 1:1250

Ordnance Survey © Crown Copyright, 100018507

There are no assets within this

map area

There are no assets within this

Ordnance Survey © Crown Copyright, 100018507

Ordnance Survey © Crown Copyright, 100018507

There are no assets within this

map area

There are no assets within this

Data updated: 31/01/21

Our Ref: 492566 - 22

Ordnance Survey © Crown Copyright, 100018507

There are no assets within this map area

Ordnance Survey © Crown Copyright, 100018507

Ordnance Survey © Crown Copyright, 100018507

There are no assets within this map area

Ordnance Survey & Crown Copyright, 100018507

There are no assets within this

map area

Ordnance Survey © Crown Copyright, 100018507

There are no assets within this

map area

Ordnance Survey @ Crown Copyright, 100018507 There are no assets within this map area

Ordnance Survey © Crown Copyright, 100018507

There are no assets within this

map area

Ordnance Survey © Crown Copyright, 100018507 There are no assets within this map area

Ordnance Survey © Crown Copyright, 100018507

Ordnance Survey © Crown Copyright, 100018507

There are no assets within this

map area

There are no assets within this map area

Ordnance Survey © Crown Copyright, 100018507

There are no assets within this

map area

Ordnance Survey © Crown Copyright, 100018507

Ordnance Survey © Crown Copyright, 100018507

There are no assets within this

map area

There are no assets within this map area

Ordnance Survey © Crown Copyright, 100018507

Ordnance Survey © Crown Copyright, 100018507

There are no assets within this

map area

There are no assets within this map area

Ordnance Survey © Crown Copyright, 100018507

There are no assets within this

map area

Ordnance Survey © Crown Copyright, 100018507

There are no assets within this

map area

Ordnance Survey © Crown Copyright, 100018597

There are no assets within this

map area

Ordnance Survey © Crown Copyright, 100018507 There are no assets within this map area

Ordnance Survey © Crown Copyright, 100018507

There are no assets within this

Ordnance Survey © Crown Copyright, 100018507

There are no assets within this

map area

map area

Ordnance Survey © Crown Copyright, 100018507

There are no assets within this

map area

Ordnance Survey © Crown Copyright, 100018507 There are no assets within this

Ordnance Survey © Crown Copyright, 100018507

There are no assets within this

map area

map area

Ordnance Survey © Crown Copyright, 100018507

Ordnance Survey © Crown Copyright, 100018507

There are no assets within this

map area

There are no assets within this map area

Ordnance Survey © Crown Copyright, 100018507 There are no assets within this map area

Ordnance Survey © Crown Copyright, 100018507

There are no assets within this

map area

Ørdnance Survey © Crown Copyright, 100018507

Ordnance Survey © Crown Copyright, 100018507

There are no assets within this

map area

There are no assets within this map area

Ordnance Survey © Crown Copyright, 100018507

There are no assets within this

map area

Ordnance Survey © Crown Copyright, 100018507 There are no assets within this map area

Ordnance Survey © Crown Copyright, 100018507

There are no assets within this

map area

Ordnance Survey © Crown Copyright, 100018507 There are no assets within this map area

Ordnance Survey © Crown Copyright, 100018507

There are no assets within this

map area

Ordnance Survey © Crown Copyright, 100018507

There are no assets within this

map area

map area

Ordnance Survey © Crown Copyright, 100018507

There are no assets within this

There are no assets within this

Ordnance Survey © Crown Copyright, 100018507

Map Centre: 518638,254986

There are no assets within this

Ordnance Survey © Crown Copyright, 100018507

Ordnance Survey @ Crown Copyright, 100018507

There are no assets within this

map area

Ordnance Survey © Crown Copyright, 100018507

Ordnance Survey © Crown Copyright, 100018507

There are no assets within this

map area

There are no assets within this

Ordnance Survey © Crown Copyright, 100018507

There are no assets within this

Wastewater Plan A0

This plan is provided by Anglian Water pursuant its obligations under the Water Industry Act 1991 sections 198 or 199. It must be used in conjunction with any search results attached. The information on this plan is based on data currently recorded but position must be regarded as approximate. Service pipes, private sewers and drains are generally not shown. Users of this map are strongly advised to commission their own survey of the area shown on the plan before carrying out any works. The actual position of all apparatus MUST be established by trial holes. No liability whatsoever, including liability for negligence, is accepted by Anglian Water for any error or inaccuracy or omission, including the failure to accurately record, or record at all, the location of any water main, discharge pipe, sewer or disposal main or any item of apparatus. This information is valid for the date printed. This plan is produced by Anglian Water Services Limited (c) Crown copyright and database rights 2020 Ordnance Survey 100022432. This map is to be used for the purposes of viewing the location of Anglian Water plant only. Any other uses of the map data or further copies is not permitted. This notice is not intended to exclude or restrict liability for death or personal injury resulting from negligence.

Surface Sewer Combined Sewer Private Sewer*

There are no assets within this

____ **J.J.J.**J -----

Date: 09/02/21

Sewage Treatment Works Public Pumping Station Decommissioned Pumping Station

duncan@cornerstoneprojects.co.uk

*(Colour denotes effluent type



Manhole Reference Easting Northing Liquid Type Cover Level Invert Level Depth to Invert	Manhole Reference Easting Northing Liquid Type Cover Level Invert Level Depth to Invert	Manhole Reference Easting Northing Liquid Type Cover Level Invert Level Depth to Invert	Manhole Reference Easting Northing Liquid Type Cover Level Invert Level Depth to Invert	Manhole Reference Easting Northing Liquid Type Cover Level Invert Level Depth to Invert	Manhole Reference Easting Northing Liquid Type Cover Level Invert Level Depth to Invert
					Our Ref: 492566 -